
Doc No: RDC-128688 – 28 June 2010 1 File No: 65-12-020

## LAKES A ZONE - SENSITIVE RURAL MANAGEMENT AREA

# Checklist of all District Plan Land Use Activity Rules Applicable To The Lakes A Zone - Sensitive Rural Area



This checklist brings together <u>all</u> of the District Plan rules applicable to land use activities within the Lakes A zone - Sensitive Rural Management Area. It's aim is to provide a comprehensive list of the rules in a useful format to assist both those proposing projects involving land use activities and Council staff assessing applications for projects. Working through the checklist will identify:

- rules relevant to a particular project & those that are not applicable,
- the level of information required to be provided in a Project Information Memorandum (PIM) application to ascertain compliance with rules or otherwise
- whether a land use consent is required. If so, the type of consent required.

Please note there is another checklist available which has been specifically designed for alterations and additions to existing houses and also for accessory buildings such as garages which maybe more applicable to your project. In addition to the District Plan rules there are also regional council plans & rules that may apply to your proposal.

The Planning Services team has a Duty Planner service available free of charge to help identify which parts of the District Plan apply to your proposal. For projects within the Lakes A Zone we strongly recommended that you or your consultant make use of this service by making an appointment with the Duty Planner as early as possible during the design of your proposal. Please phone (07) 348 4199 for an appointment. Email enquiries can be sent to planenquiry@rdc.govt.nz.

It is hoped that by identifying relevant rules prior to designing site works and buildings the need for a land use consent may be avoided altogether. Alternatively, if compliance can not be achieved or it is proposed to undertake activities outside of the permitted rules this can be identified early on in the planning process. The type of land use consent required can be ascertained allowing any applicable assessment criteria to be identified, considered at the time of design and addressed in any land use application.

This checklist is not intended to be a substitute for reading the Lakes A part of the District Plan. Please consult Part Twenty of the District Plan for the complete text. Copies of the District Plan are available at the Planning Services Counter, the Rotorua Public Library, or on the Council's website <a href="www.rdc.govt.nz">www.rdc.govt.nz</a> under Our Services/ District Plan / Policy / District Plan.

#### **HOW TO USE THIS CHECKLIST:**

This checklist can be used EITHER by filling out a hard copy of it of it OR alternatively filling it out electronically.

Copies are available from the Planning Services Office and can be posted to you. Please phone (07) 348 4199 to arrange this. An electronic version is available from the Rotorua District Council's website <a href="www.rdc.govt.nz">www.rdc.govt.nz</a> or can be emailed to you if you contact the Planning Services Dept by phoning (07) 348 4199 or by emailing planenquiry@rdc.govt.nz.


The electronic version has field codes through it where comment is required. To turn the field codes on press Alt F9. Press F11 to reach each field code within the checklist.

#### **PLEASE NOTE:**

- 1. All words within the rules shown in *italic* are defined in the Definitions section of the Lakes A part of the District Plan (Part Twenty). Those most likely to be related to your project are attached as the last pages to this form. Please consult the definitions as you come across words in *italic* within the checklist.
- 2. Numbering of the rules within this checklist are the same as that within the full text.
- 3. Please note that in most cases the land between the private property boundary & the existing road seal is likely to be within the zoned Sensitive Rural Management Area NOT within the Sensitive Rural Management Area. Please confirm by checking the Planning Maps. For any work in this area such as improvement to existing access way or new works the Sensitive Rural rules need to be used. This checklist only contains the rules applicable to land zoned Sensitive Rural.

APPLICANT'S NAME:	
PROPERTY ADDRESS:	
BRIEF DESCRIPTION OF ACTIVITY:	

Rule	Permitted Activity Rules	Activities requiring Land use consent  Indicate whether the proposed work:  complies or will comply with the permitted rule, (demonstrate how in application)  requires land use consent. If so what type?  or alternatively that the rule is not applicable to the activity (N/A),  For Council use  whether further information is required to determine whether permitted or otherwise
	ACTIVITIES RULES	
2.0 Indigenous Vegetation Disturbance	B2.1.1 Indigenous Vegetation Disturbance complying with any of the following conditions:  1 It is disturbance of indigenous vegetation where:  a. it is an indigenous vegetation unit that is less than 250m² in area; or  b. it is an understorey of indigenous species within an established plantation forest; or  c. it is natural regeneration of indigenous vegetation that has established on forest road margins and skid sites within an exotic plantation forest since it was planted, and the disturbance is incidental to the management of the plantation forest; or  d. it is an understorey of indigenous vegetation species beneath a closed canopy of naturally established or wilding exotic tree species (refer Diagram below)	B2.2 Controlled Activities  There are no Controlled Activities.  B2.3 Restricted Discretionary Activities  There are no Restricted Discretionary Activities.  B2.4 Discretionary Activities  B2.4.1 Any Indigenous Vegetation Disturbance that does not comply with the conditions for Permitted Activities.  B2.5 Non-Complying Activities  There are no Non-Complying Activities.



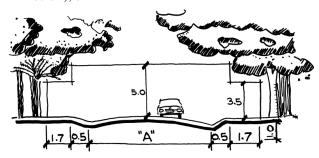
(a cover of *indigenous vegetation* beneath a scattered cover of exotic tree species is not included – refer to Diagram below);



or

- e. it is an area of indigenous tree species planted and managed as a *plantation* forest or for other commercial purposes; or
- it is indigenous plantings established for landscaping or amenity purposes; or
- g. it is rushes in pasture; or
- h. it is bracken fern (*Pteridium esculentum*) or hard fern (*Paesia scaberula*); or
- it is indigenous vegetation that is less than 2 metres in height that has regenerated naturally following repeated clearance for farming purposes and the clearance is to maintain an existing farming operation, but does not include areas of treefern-dominant indigenous vegetation;
  - provided that the *disturbance* is located outside a *riparian* area; and is not on a slope that exceeds 25°; or
- 2. It is *disturbance* of naturally regenerating *indigenous vegetation* within 2 metres of a maintained fence; or
- 3. It is *disturbance* of *indigenous vegetation* within 5 metres of a *habitable building*; or
- 4. It is trimming of *indigenous vegetation* where the vegetation does or will within two years do any of the following:

- a) interfere with the operation of existing electricity and telecommunication lines that are *Permitted Activities* under **Rules A37.1.1**, **A37.1.2**, **B37.1.1** and **B37.1.2** or interfere with the safe operation of an existing underground gas pipeline; or
- b) be within 5 metres vertical height from a carriageway or the shoulder of a public *road, private road, private way* or an onsite manoeuvring area (i.e. overhanging branches); or
- c) be within 3.5 metres vertical height above or one (1) metre below the services corridor of a public *road* (Refer Diagram below); or



#### Note:

- 1. 'A' Existing sealed carriageway width, or where the *road* is to be widened, in accordance with **Rule 33.1.1.**
- 2. All vertical measurements are to be taken from the centreline of the carriageway formation (ie: 3.5m and 5.0m), and apply equally to each side of the *road*.
- 3. All measurements are in metres.
- 5. It is *disturbance* of *indigenous vegetation* that does or will within two years obstruct a view from a *viewpoint*;

#### But not where:

- 6. It is disturbance of indigenous vegetation associated with a geothermal feature; or
- 7. It is disturbance of indigenous vegetation within a RAP or a\_PNA; or
- 8. It is *disturbance* of a rare or threatened *indigenous plant species* or *vegetation type*; or

		9.	It is <i>disturbance</i> of planted or naturally established <i>indigenous</i> vegetation that is protected as a condition of a resource consent.		
3.0	B3.1.1		notic Vegetation Disturbance in a riparian area complying with any of e following conditions:	B3.2	Controlled Activities  There are no Controlled Activities.
Exotic Vegetation Disturbance in		1.	The vegetation within a minimum distance of 10 metres from a	D2 2	
Riparian Area			waterbody or geothermal feature is replaced with a permanent cover of indigenous vegetation (by natural regeneration or planting)	B3.3	Restricted Discretionary Activities  There are no Restricted Discretionary Activities.
			and where the balance of the <i>riparian area</i> which has been disturbed is replanted with either exotic or indigenous tree or shrub	B3.4	Discretionary Activities  Discretionary Activities
			species; or	B2.4.1	Any Exotic Vegetation Disturbance
		2.	The vegetation does or will within two years obstruct the view obtained from a <i>viewpoint</i> ; or	B2.4.1	in the <i>riparian areas</i> that does not comply with the <i>conditions</i> for
		3.	The vegetation will adversely affect the ecological integrity or		Permitted Activities.
			viability, or species diversity of any area of <i>indigenous vegetation</i> ; or	B3.5	Non-Complying Activities
		4.	It is trimming of the <i>exotic vegetation</i> where the vegetation does or will within two years do any of the following:		There are no Non-Complying Activities.
			a) interfere with the operation of existing electricity and telecommunications lines that are <i>Permitted Activities</i> under <b>Rules A37.1.1</b> , <b>A37.1.2</b> , <b>B37.1.1</b> and <b>B37.1.2</b> or interfere with the safe operation of an existing underground gas pipeline; or		
			b) be within 5 metres vertical height from a carriageway or the shoulder of a public <i>road</i> , <i>private road</i> , <i>private way</i> or an on-site manoeuvring area (i.e. overhanging branches); or		
			c) be within 3.5 metres vertical height above or one (1) metre below the services corridor of a public <i>road</i> (Refer Diagram below).		
			5.0 3.5 1.7 9.		

		<ol> <li>'A' – Existing sealed carriageway width, or where the road is to be widened, in accordance with Rule 33.1.1.</li> <li>All vertical measurements are to be taken from the centreline of the carriageway formation (ie: 3.5m and 5.0m), and apply equally to each side of the road.</li> <li>All measurements are in metres</li> </ol>		
4.0	4.1	Permitted Activities		
Spec Vegtn	4.1.1	Exotic Tree Establishment complying with the following condition:	4.2	Controlled Activities
Disturbance & Establishment Rules		1. The vegetation does or will not when mature obstruct the view obtained from a <i>viewpoint</i> .	4.2.1	Forest Harvesting on any <i>site</i> which is accessed from Spencer Road or Millar Road.
	4.1.2	Notwithstanding any other rule, the removal of <i>pest plants</i> as specified in the Regional Pest Plant Management Strategy.		Council shall reserve its control and may impose <i>conditions</i> on the following matters:
				• The timing of transport of exotic vegetation off-site.
				• Dust prevention or mitigation measures.
				In addition to the above, Council may impose a bond to ensure satisfaction of <i>conditions</i> of consent and a charge to cover monitoring costs
			4.2.2	Forest harvesting in the covenanted areas at Lake Tikitapu and Lake Rotokakahi as shown on DPS 54801.
				Council shall reserve its control and may impose <i>conditions</i> on the following matters:
				• The staging, the time of day, season and weather <i>conditions</i> when the harvesting can take place.
				• Measures to address nuisance <i>effects</i> such as noise.
				• The management of the transport

of harvested logs to reduce adverse effects on the community and roading safety.

• The replanting of areas of harvested forest in species and patterns that maintain the landscape

values of the area and that are capable of being selectively

managed.Dust prevention or mitigation measures.

In setting *conditions* on any consent, Council will consider any agreement or covenant that exists between the Crown and the Licensee that meets the objectives of this *Plan*. In particular, Council will consider using the covenants that exist between the Crown and the Licensee dated 30 April 1990 as a basis for *conditions* on a consent. Because of the nature of the activity, Council will consider giving a long term consent with a review clause.

In addition to the above, Council may impose a bond to ensure satisfaction of *conditions* of consent and a charge to cover monitoring costs.

#### 4.3 Restricted Discretionary Activities

There are no *Restricted Discretionary Activities*.

#### 4.4 Discretionary Activities

4.4.1 Any Exotic Tree Establishment that does not comply with the *conditions* for *Permitted Activities*.

### 4.5 Non Complying Activities

There are no Restricted Discretionary Activities.

5.1

#### Earthworks

5.0

C5.1.1 *Earthworks* complying with the following *conditions*:

**Permitted Activities** 

- 1. The *earthworks* are outside a *riparian area*; and
- The earthworks do not disturb any recorded heritage feature including historic places, archaeological sites and waahi tapu; and
- 3. The fill is *cleanfill* and has a vertical dimension that does not exceed 450mm; and
- 4. The excavation has a vertical dimension that does not exceed 1500mm (1.5 metres); and
- 5. The *earthworks* are on *slopes* that do not exceed 15°; and
- 6. The *earthworks* do not exceed 100m<sup>3</sup>; and
- 7. The *earthworks* are outside an *ephemeral watercourse*; and
- 8. The *earthworks* are, or each planned separate stage of earthwork is, completed within 3 months.
- C5.1.2 Notwithstanding **Rule C5.1.1**, the *earthworks* are for farm or forestry tracks or for forestry skid sites complying with the following *conditions*:
  - 1. They cannot be seen from a lake, viewpoint or public reserve; and
  - 2. The *earthworks* are outside a *riparian area*; and
  - 3. The fill is *cleanfill*; and
  - 4. The *earthworks* do not disturb any recorded heritage feature including *historic places*, archaeological sites and *waahi tapu*; and
  - 5 The *earthworks* are outside an *ephemeral watercourse*; and
  - The *earthworks* are, or each planned separate stage of earthwork is, completed within 3 months.
- C5.1.3 Temporary stockpiling of re-useable earth or rock material complying with the following *conditions*:
  - 1. It is outside a *riparian area*, *ephemeral watercourse*, or the 2% *AEP lake* flood level; and
  - 2. It is inert; and
  - 3. It is entirely removed within 6 months; and
  - 4. It does not disturb any recorded heritage feature including *historic places*, archaeological sites and *waahi tapu*.

#### C5.2 Controlled Activities

There are no Controlled Activities.

#### C5.3 Limited Discretionary Activities

- C5.3.1 Earthworks that cannot be seen from a lake, viewpoint or public reserve and which comply with the following standards:
  - 1. The *earthworks* are outside a *riparian area*; and
  - 2. The *earthworks* do not disturb any recorded heritage feature including *historic places*, archaeological sites and *waahi tapu*; and
  - 3. (a) The *earthworks* are on *slopes* that exceed 15° but do not exceed 24°; or
    - (b) The fill is *cleanfill* and has a vertical dimension that exceeds 450mm and does not exceed 1500mm (1.5 metres); or
    - (c) The excavation has a vertical dimension that exceeds 1500mm (1.5 metres) but does not exceed 2.5 metres.

Council shall restrict its discretion and may impose *conditions* in respect of the following matters:

- Geotechnical design.
- Land stability management.
- \* Stormwater and sediment management.
- \* Any effect on an historic place, archaeological site, or waahi tapu both recorded and unrecorded.

- C5.1.4 Notwithstanding **Rule C5.1.1**, *Earthworks* for the upgrading of the existing formation of farm and forestry tracks or existing forestry skid sites where they can be *seen* from a *lake*, *viewpoint* or *public reserve* complying with the following *conditions*:
  - 1. The earthworks are outside a riparian area; and
  - 2. The earthworks are outside an ephemeral watercourse; and
  - 3. The *earthworks* do not disturb any recorded heritage feature including *historic places*, archaeological sites and *waahi tapu*; and
  - 4. The excavation has a vertical dimension that does not exceed 1500mm (1.5 metres); and
  - The fill is clean fill and has a vertical dimension that does not exceed 450mm; and
  - 6. Surplus earth material is not disposed of by sidecasting; and
  - 7. The unvegetated bare earth *slope* faces are vegetated upon completion of the works, using rapid revegetation techniques such as hydro-seeding; and
  - 8. The *earthworks* or each planned separate stage is/are completed within 3 months.

- \* The location on-site, the extent, method, staging, time of day, season and weather conditions under which earthworks can be undertaken.
- \* The location and size of *building* platforms.
- \* Measures to avoid, remedy or mitigate *effects* on any view obtained from a *lake*, *viewpoint*, *public reserve* or public *road*.

In addition to the above, Council may impose a bond to ensure satisfaction of *conditions* of consent and a charge to cover monitoring costs.

#### C5.3.2 Earthworks for:

- (a) The upgrading of the existing formation of farm and forestry tracks and existing forestry skid sites where they can be seen from a *lake*, *viewpoint* or *public reserve* and do not comply with the *conditions* for permitted activities; and
- (b) The construction of new farm and forestry tracks and new forestry skid sites that can be seen from a lake, viewpoint or public reserve;

and which comply with the following standards:

- 1. The *earthworks* are outside a *riparian area*; and
- 2. The *earthworks* are outside an *ephemeral watercourse*; and

3. The earthworks do not disturb any recorded heritage feature including historic places, archaeological sites and waahi tapu; and Surplus earth material is disposed of not sidecasting. Council shall restrict its discretion to and may impose conditions in respect of: • Staging, season and weather conditions under which earthworks can be undertaken and be completed by; The maximum area of bare earth slope faces; Seeding and/or planting of unvegetated bare earth slope faces; Screening of effects; Stability and type of fill material; Stormwater and sediment management; and public The ease of accessibility of a view being seen from a public reserve. In addition to the above, Council may impose a bond to ensure satisfaction of conditions of consent and a charge to cover monitoring costs. C5.3.3 *Earthworks* in ephemeral watercourses. Council shall restrict its discretion and may impose conditions in respect of the following matter:

			C5.4 C5.4.1	1 Measures to avoid sedimentation from ephemeral watercourses.  Discretionary Activities  Earthworks that do not comply with the conditions for Permitted Activities or are not Restricted Discretionary Activities.  Non-Complying Activities  There are no Non-Complying Activities.
6.0	6.1	Permitted Activities	A6.2	<b>Controlled Activities</b>
Building	A6.1.1	Building Platforms complying with the following conditions:		There are no Controlled Activities.
Platforms		1. They are outside a <i>riparian area</i> ; and	A6.3	Restricted Discretionary Activities
		2. They are outside an <i>ephemeral watercourse</i> or the 2% AEP lake flood level; and		There are no Restricted Discretionary Activities.
		3. They are at least 1 metre above the <i>groundwater table</i> ; and	A6.4	Discretionary Activities
		system; and 5. They can be accessed by a vehicular access that can be formed	A6.4.1	Any <i>Building Platforms</i> that do not comply with the <i>conditions</i> for <i>Permitted Activities</i> .
			A6.5	Non-Complying Activities
		indigenous vegetation disturbance; and	A0.3	There are no <i>Non-Complying</i>
		6. They are not on <i>land</i> with <i>slopes</i> that exceed 24°; and		Activities.
		7. They are not located within a 25 metre <i>buffer</i> of any scenic <i>road</i> boundary; and		
		8. They are not located within a 10 metre <i>buffer</i> of a <i>site</i> boundary; and		
		9. They are located clear of any areas of instability or known natural or artificial hazard.		
7.0	7.1	Permitted Activities		
Buildings	A7.1.1	Buildings complying with the following conditions for Permitted Activities.		

8.0	8	8.1	Permitted Activities	A8.2	<b>Controlled Activities</b>
Second Ha	nd 4	A8.1.1	Resited Second Hand Buildings on sites are not Permitted Activities.		There are no Controlled Activities.
Buildings				A8.3	<b>Restricted Discretionary Activities</b>
				A8.3.1	Any Resited Second Hand Buildings.
					Council shall restrict its discretion and may impose <i>conditions</i> in respect of the following matters:
				*	The external cladding and appearance of <i>building</i> , including assessment of whether the finish and detail is compatible with the era of the <i>building</i> .
				*	The nature and timing of any upgrading work to be done to achieve a standard of appearance equivalent to a new <i>building</i> .
				*	The ability to comply with the requirements of the New Zealand Building Code.
				*	The degree to which the work facilitates the relocation of a heritage <i>building</i> .
				ir C	n addition to the above, Council may mpose a bond to ensure satisfaction of <i>onditions</i> of consent and a charge to over monitoring costs.
				A8.4	Discretionary Activities
					There are no Discretionary Activities.
				A8.5	Non-Complying Activities
					There are no Non-Complying Activities.
9.0	9	9.1	Permitted Activities	A9.2	<b>Controlled Activities</b>
fences for de	er	A9.1.1	Except as provided for in <b>Rule 37.0</b> , <i>structures</i> complying with the following <i>conditions</i> :		There are no Controlled Activities.
and goat farming	3		1. Exterior surfaces including the roof, that are finished in reflectivity values between 0 and 37%; and		

4. Except for poles for road safety lighting purposes that do not exceed 13 metres, the maximum height shall not exceed 6 metres above ground level.  A9.1.2 Structures that are temporary and are located on a site or road for a period that does not exceed one (1) month in any calendar year or for the time the structure is required to complete the construction of a building.  **The height of structures.**  **Reflectivity values – the level of reflectivity.**  **The location and placement of the structure on site.**  **The extent to which any lighting is visible or obtrusive when seen from a lake, viewpoint or public reserve.  In addition to the above, Council may impose a bond to ensure satisfaction of conditions of consent and a charge to cover monitoring costs.  **A9.4*  Discretionary Activities*  There are no Discretionary Activities.  **A9.5*  Non-Complying Activities*  There are no Non-Complying Activities.  **There are no Controlled Activities.**  C9.2 Controlled Activities.  There are no Restricted Discretionary Activities.  There are no Restricted Discretionary Activities.		<ol> <li>Except for <i>structures</i> accessory to a <i>Marae</i>, they cannot be <i>seen</i> from a <i>lake</i> or a <i>viewpoint</i>; and</li> <li>Except for <i>structures</i> accessory to a <i>Marae</i>, they cannot be <i>seen</i></li> </ol>	<b>A9.3</b> A9.3.1	Restricted Discretionary Activities  Any structures that do not comply with the conditions for Permitted
lighting is visible or obtrusive when seen from a lake, viewpoint or public reserve.  In addition to the above, Council may impose a bond to ensure satisfaction of conditions of consent and a charge to cover monitoring costs.  A9.4 Discretionary Activities  There are no Discretionary Activities  There are no Non-Complying Activities.  C9.1.1 Deer Farming where fences comply with the following conditions:  1. Minimum fence height above ground; and 2 metres. 2. Line wires: 13 – All line wires fastened to inside of posts with the exception  lighting is visible or obtrusive when seen from a lake, viewpoint or public reserve.  C9.1.1 Deer Farming where fences comply with the following conditions:  There are no Non-Complying Activities.  C9.2 Controlled Activities.  There are no Controlled Activities.  There are no Controlled Activities.  There are no Restricted Discretionary Activities  There are no Restricted Discretionary Activities.	A9.1.2	<ul> <li>4. Except for poles for <i>road</i> safety lighting purposes that do not exceed 13 metres, the maximum <i>height</i> shall not exceed 6 metres above <i>ground level</i>.</li> <li>Structures that are temporary and are located on a <i>site</i> or <i>road</i> for a period that does not exceed one (1) month in any calendar year or for the</li> </ul>		Council shall restrict its discretion and may impose <i>conditions</i> in respect of the following matters:  * Landscaping.  * The <i>height</i> of <i>structures</i> .  * Reflectivity values – the level of reflectivity.  * The location and placement of
There are no Discretionary Activities.  A9.5 Non-Complying Activities  There are no Non-Complying Activities.  C9.1.1 Deer Farming where fences comply with the following conditions:  1. Minimum fence height above ground; and 2 metres.  2. Line wires: 13 – All line wires fastened to inside of posts with the exception  There are no Controlled Activities  C9.2 Controlled Activities  There are no Controlled Activities.  C9.3 Restricted Discretionary Activities  There are no Restricted Discretionary Activities				lighting is visible or obtrusive when seen from a lake, viewpoint or public reserve.  In addition to the above, Council may impose a bond to ensure satisfaction of conditions of consent and a charge to cover monitoring
C9.1.1 Deer Farming where fences comply with the following conditions:  1. Minimum fence height above ground; and 2 metres.  2. Line wires: 13 – All line wires fastened to inside of posts with the exception  A9.5 Non-Complying Activities  There are no Non-Complying Activities  C9.2 Controlled Activities  There are no Controlled Activities.  C9.3 Restricted Discretionary Activities  There are no Restricted Discretionary Activities			A9.4	Discretionary Activities
There are no Non-Complying Activities.  C9.1.1 Deer Farming where fences comply with the following conditions:  1. Minimum fence height above ground; and 2 metres.  2. Line wires: 13 – All line wires fastened to inside of posts with the exception  There are no Non-Complying Activities  C9.2 Controlled Activities  There are no Controlled Activities.  C9.3 Restricted Discretionary Activities  There are no Restricted				·
1. Minimum fence height above ground; and  2 metres.  2. Line wires:  13 – All line wires fastened to inside of posts with the exception  There are no Controlled Activities.  C9.3 Restricted Discretionary Activities  There are no Restricted			A9.5	There are no Non-Complying
2 metres.  2. Line wires:  13 – All line wires fastened to inside of posts with the exception  There are no Restricted Discretionary Activities  There are no Restricted Discretionary Activities	C9.1.1	Deer Farming where fences comply with the following <i>conditions</i> :	C9.2	Controlled Activities
2. Line wires:  13 – All line wires fastened to inside of posts with the exception  Activities  There are no Restricted Discontinuous Activities		1. Minimum fence <i>height</i> above ground; and		There are no Controlled Activities.
13 – All line wires fastened to inside of posts with the exception			C9.3	· ·

3. Wire spacings:

Minimum of 8 wires up to 1.2 metres high, maximum of 150mm apart.

Minimum of 5 wires above 1.2 metres high, maximum of 250mm apart.

4. *Height* above ground to first wire:

No greater than 75mm.

- 5. Batten and stay wire spacings.
  - \* Netting:

Maximum 300mm up to 1.2 metres high. Above 1.2 metres maximum 800mm. No hinge joint netting with stay wire spacings greater than 200mm to be used for up to 1.2 metres in fence *height*.

\* Battens:

Maximum 600mm apart (fallow);

Maximum 800mm apart (other deer species).

6. Wire gauge:

2.5mm galvanised high tensile or wire equal to or of greater tensile strength.

7. Post spacings:

Maximum 5 metres.

8. Post sizes:

No greater than 75mm

- \* Rounds minimum 100mm small end diameter;
- \* Half rounds 175mm minimum face width;
- \* Quarter rounds 100mm smallest face width; or
- Minimum post length of 2.7 metres.
- 9. Strainer Posts:
  - \* Rounds minimum 175mm small end diameter; or
  - \* Minimum post length of 3.0 metres.
- 10. Strainer Distances:

Maximum of 400 metres.

#### **C9.4** Discretionary Activities

There are no Discretionary Activities.

#### **C9.5** Non-Complying Activities

C9.5.1 Deer or goat fences that do not comply with the conditions for *Permitted Activities*.

11. Stays:

Minimum of 120mm small end diameter and minimum length of 2.7 metres. Tie backs and internal angle stays are acceptable.

12. Footings:

Footings for strainer and gate posts shall be hardfill or concrete.

13. Top-Up Fences:

Base fence must be in a sound condition, contain a minimum of 8 line wires up to 1.2 metres with maximum wire spacings no greater than that listed in number 3 above.

#### 14. Gates:

- \* Timber minimum height of 1.9 metres. Rails minimum 100mm x 25mm. Three uprights (one centred) and two diagonal stays on each side of gate. Minimum of M10 bolts to be used. Rail spacings to 0.2 metres high maximum 100mm apart. Above 1.2 maximum 150mm apart.
- \* Steel minimum *height* over frame of 1.9 metres, minimum wall thickness of 3mm. Internal diameter 25mm. Gate covered with chain link of maximum aperture of 75mm and minimum wire gauge of 3.15mm. Mesh should be laced with minimum 2mm gauged wire. Hardfill under all external gates.

#### 15. Gate Hinges:

Hinges and gudgeons to be a minimum of 20mm diameter. One hinge reversed or otherwise constructed to prevent the gate from being lifted off.

16. Gate Locks:

Must comprise a sturdy chain and padlock.

17. Hanging Gates:

Hung gates must butt against the full inside surface of the latching post and open inwards.

18. Flood Gates:

That do not allow animals to pass through.

19. Culverts:

That do not allow animals to pass through.

- 20. Staples:
  - \* Post minimum of 50mm in length and minimum gauge of 4.0mm.
  - \* Batten:

Softwood – minimum of 30mm in length and minimum gauge of 3.15mm.

Hardwood – minimum of 27mm x 2.8mm.

\* Steel fasteners for concrete posts can be used.

#### 21. Netting:

No hinge joint netting with spacings greater than 200mm. Stay wire spacings shall be used below 1.2 metres in *height* above *ground level*.

22. Loading and Handling Facilities:

Loading and handling facilities to be located within the perimeter fence.

- C9.1.2 Goat Farming where fences comply with the following *conditions*:
  - Bulldozed line or benching or best practice as defined in the Goat Farm Code of Practice 2001.
  - 2. 9 wires (kept tight at all times):
    - \* Minimum high tensile 2.5mm diameter galvanised steel.
    - \* Bottom wire should be placed 80mm above *ground level* and, above that, wires placed at the following internals 100, 100, 100, 110, 120, 135, 150 and 165mm. The top wire should be approximately 50mm below the top of the post.
  - 3. No internal stays.
  - 4. Post to be at the following spacings:
    - \* less than  $30^{\circ}$  ground slope 5 metre.
    - \*  $30^{\circ}$  to less than  $45^{\circ}$  4 metre.
    - \*  $45^{\circ}$  or more 3 metre.
  - 5. Battens to be at 1 metre intervals.
  - 6. Flood gates that do not allow animals to pass through.
  - 7. Culverts that do not allow animals to pass through.

10.0	10.1	<b>D</b>	'' 1 h /' ''	10.3	C 4 B 1 4 4 4 4
10.0	10.1		mitted Activities	10.2	Controlled Activities
Lake Structures	ures 10.1.1 The following <i>Lake Structures</i> :	•		There are no Controlled Activities.	
		1.	Existing public boat launching ramps and adjacent associated	10.3	Restricted Discretionary Activities
		2.	jetties as identified on the Planning Maps and the maintenance or replacement of these boat ramps and jetties.  Buoys, poles, lights, beacons, and safety booms, for navigation, safety or regulatory purposes.	10.3.1	Private lake structures where no access is available to a site from a road, private road or private way, or jetty on adjoining land in same ownership.
					Council shall restrict its discretion and may impose <i>conditions</i> in respect of the matters contained in <b>RD10.1</b> and <b>RD10.2</b> .
				10.4	Discretionary Activities
				10.4.1	New <i>public lake structures</i> where the width does not exceed 4.2 metres, the length does not exceed 20 metres and the area does not exceed 50m <sup>2</sup> .
				10.5	Non-Complying Activities
				10.5.1	New private lake structures which are not Restricted Discretionary Activities.
				10.5.2	New <i>Public Lake Structures</i> which are not Permitted or <i>Discretionary Activities</i> .
11.0	11.1	Per	mitted Activities	11.2	Controlled Activities
Hard Surfaces	C11.1.1	Hard	Surfaces complying with the following conditions:		There are no Controlled Activities.
		1.	Hard surface coverage not exceeding 0.5% or 600m² whichever	11.3	<b>Restricted Discretionary Activities</b>
		is the lesser; and 2. They are outside a <i>riparian area</i> .		11.3.1	Any <i>Hard Surfaces</i> that do not comply with the <i>conditions</i> for <i>Permitted Activities</i> .
					Council shall restrict its discretion and may impose <i>conditions</i> in respect of the matters contained in <b>RD11.1</b> and <b>RD11.2</b> .
				11.4	Discretionary Activities
					There are no Discretionary Activities.

			11.5	Non-Complying Activities
				There are no Non-Complying Activities.
12.0	12.1	Permitted Activities	12.2	<b>Controlled Activities</b>
Recreational	12.1.1	Notwithstanding any rules regulating indigenous vegetation disturbance,		There are no Controlled Activities.
Opportunities		exotic vegetation disturbance, or earthworks, the establishment and maintenance of walking tracks to provide pedestrian access to enable the	12.3	<b>Restricted Discretionary Activities</b>
		appreciation of outstanding landscapes and natural features, and historic sites complying with the following <i>conditions:</i>		There are no Restricted Discretionary Activities.
		a) The track formation and/or vegetation <i>disturbance</i> is less than 1.5	12.4	Discretionary Activities
		metres wide; and	12.4.1	New access lanes.
		b) Recorded heritage features including <i>historic pla</i> archaeological sites and <i>waahi tapu</i> are not disturbed;	12.5	Non-Complying Activities
		c) Earth and debris is not placed in a <i>waterbody</i> ; and	12.5.1	Any Recreational Activities that do not comply with the <i>conditions</i> for
		d) Any walkway on Spencer Road shall be on one side of the <i>road</i>		Permitted Activities.
		except for any crossing points.	12.5.2	Vessels on any lake.
	12.1.2	Recreational activities that do not involve <i>vessels</i> or <i>motor craft</i> .		
	12.1.3	Motor craft on Lakes Rotomahana and Okataina, except for PWC (personal watercraft) and hovercraft and aircraft and helicopter landing, provided that the maximum speed shall be 5 knots within 200 metres of the shore and there shall be no person or device (other than equipment used legally for fishing) for any recreational purpose towed behind any boat.		
	12.1.4	Motor craft on Lakes Okareka and Tarawera, provided that the maximum speed shall be 5 knots within 200 metres of the shore, except where an access lane has been established.		
	12.1.5	Motor craft on Lakes Tikitapu and Okaro.		
	12.1.6	Existing access lanes on Lakes Okareka and Tarawera as shown on the Planning Maps.		

13.0	13.1	Permitted Activities	13.2	Controlled Activities
Heritage	13.1.1	Maintenance of existing domestic gardens, buildings and structures		There are no Controlled Activities.
Features		including <i>signs</i> and seasonal grazing on sites or items listed in <b>Appendix A</b> that is part of <b>Rule 1.1</b> of the Lakes A Zone (the full text version), or recorded Archaeological sites and those Maori reserves identified on the Planning Maps.	13.3	<b>Restricted Discretionary Activities</b>
				There are no Restricted Discretionary Activities.
	13.1.2	Redecoration or repair of any building listed in Appendix A that is part	13.4	Discretionary Activities
		of <b>Rule 1.1</b> of the Lakes A Zone (the full text version) to the design of and using the same or equivalent materials and appearance to those originally used.	13.4.1	Alterations, additions or reconstruction of existing <i>buildings</i> or <i>structures</i> that do not comply with
	13.1.3	<i>Marae buildings</i> on <i>sites</i> identified in <b>Appendix A</b> that is part of <b>Rule 1.1</b> of the Lakes A Zone (the full text version).		the conditions for Permitted Activities.
		Provided that in regards to <b>Rule 13.1.1 and 13.1.2</b> Council is to be formally advised in writing prior to any work being undertaken within a <i>site</i> or on an item listed in <b>Appendix A</b> that is part of <b>Rule 1.1</b> of the Lakes A Zone (the full text version) or a recorded archaeological site.	13.4.2	Except for the placement of marae buildings, the placement of any building or structure on a site or item listed in Appendix A that is part of Rule 1.1 of the Lakes A Zone (the full text version), a recorded archaeological site, or a Maori reserve identified on the Planning Maps.
			13.4.3	Excavation, construction or any other work including the use of heavy machinery immediately adjacent to or on a site or item listed in <b>Appendix A</b> that is part of <b>Rule 1.1</b> of the Lakes A Zone (the full text version) (including within the dripline of any tree listed in this Appendix), a recorded archaeological site, or a maori Reserve identified on the Planning Maps.  Where there is doubt about the exact location and extent of the archaeological site, Council shall consider the site as officially recorded to be within a radius of 100 metres.

			13.4.4 13.5 13.5.1	Trimming, pollarding or surgically treating a tree identified in <b>Appendix A</b> that is part of <b>Rule 1.1</b> of the Lakes A Zone (the full text version).  Non-Complying Activities  Any Activity that does not comply with the <i>conditions</i> for <i>Permitted Activities</i> or is not a <i>Discretionary Activity</i> .	
14.0	14.1	Permitted Activities	14.2	Controlled Activities	
Signs	14.1.1	Signs complying with the following conditions:		There are no Controlled Activities.	
_		1. They have a maximum area not exceeding 0.5m <sup>2</sup> per <i>site</i> ; and	14.3	Restricted Discretionary Activities	
		2. The maximum area may be utilised by more than one <i>sign</i> ; and		There are no Restricted	
		3. No <i>signs</i> shall be erected except as it relates to the <i>site</i> on which	14.4	Discretionary Activities.	
		it is situated; and	14.4	Discretionary Activities	
		4. They do not obscure a driver's vision or cause confusion or distraction that would compromise the safe <i>movement</i> of traffic on a public <i>road</i> ; and	14.4.1	Any signs that do not comply with the <i>conditions</i> for <i>Permitted Activities</i> .	
		5. They are not illuminated, flashing, animated or made of	14.5	Non-Complying Activities	
		reflectorised materials.		There are no Non-Complying	
	14.1.2	Temporary <i>signs</i> complying with the following <i>conditions</i> :		Activities.	
		1. They are not displayed for more than 6 <i>weeks</i> ; and			
		2. They have a maximum area not exceeding 3m <sup>2</sup> .			
15.0	15.1	Permitted Activities	C15.2	Controlled Activities	
Outdoor Storage	C15.1.1	Outdoor storage complying with the following conditions:		There are no Controlled Activities.	
J		1. Its total volume at any one time does not exceed 100m³ unless the material(s) are required for an on-site development or land			

- 2. It cannot be *seen* from a *lake*, *viewpoint* or *public reserve*) provided that, when the *outdoor storage* is part of an activity on a *public reserve* and can be *seen* on the same reserve, this *condition* shall not apply; and
- 3. It does not generate any objectionable odour at any *site* boundary; and
- 4. The area on which it is stored is outside an *ephemeral* watercourse, riparian area, or the 2% AEP lake or river flood level; and
- 5 It is inert.

#### C15.3 Limited Discretionary Activities

C15.3.1 Outdoor Storage that exceeds 100m³ but does not exceed 200m³ and where the material is not required for an on-site development or land management work.

Council shall restrict its discretion and may impose *conditions* in respect of the following matters:

- \* Whether it generates any objectionable odour at any *site* boundary; and
- \* Whether it can be *seen* from any abutting *sites*; and
- \* Whether it can be *seen* from a *lake*, a *viewpoint*, a *public reserve* or a public *road*; and
- \* Whether the area on which it is stored is located within an *ephemeral watercourse* or the 2% *AEP lake* flood level.
- C15.3.1 In addition to the above, Council may impose a bond to ensure satisfaction of *conditions* of consent and a charge to cover monitoring costs.

#### C15.4 Discretionary Activities

- C15.4.1 *Outdoor Storage* where materials are to be used off-site, or processed or manufactured on-site for sale or use off-site.
- C15.4.2 Any *Outdoor Storage* that is not a *Restricted Discretionary Activity*.

#### C15.5 Non-Complying Activities

C15.4.1 There are no *Non-Complying Activities*.

16.0	16.1	Permitted Activities	B16.2	Controlled Activ	vities
Helicopter		Helicopter Landing Areas are not Permitted Activities.		There are no Con	
Landing Areas			B16.3	Restricted Activities	Discretionary
			B16.3.1	Helicopter Land facilitate existing conservation mand where no access is from a road, privativaly. Council shall rest	g farming and agement activities available to a site te road or private
				and may impos respect of the follow	e conditions in
				* The standards of is part of <b>Rule 1</b> Zone (the full tex	.1 of the Lakes A
				* Frequency of use	•
				* Specifying flight natural character noise levels of tra	including ambient
				* Specifying hours	of operation.
				building or st	values of any tructure that is the definition of a
				In addition to the may impose a satisfaction of <i>con</i> and a charge to costs.	bond to ensure ditions of consent
			B16.4	Discretionary Ac	tivities
				There are no Activities.	o Discretionary

	1			
			B16.5	<b>Non-Complying Activities</b>
			B16.5.1	Helicopter Landing Areas that are not Restricted Discretionary Activities.
	BUILDI	NG DESIGN RULES		
17.0	17.1	Permitted Activities	17.2	<b>Controlled Activities</b>
Site Coverage of	C17.1.	Site coverage not exceeding 400m <sup>2</sup> or 0.2% whichever is the greater and		There are no Controlled Activities.
Buildings		where the <i>site coverage</i> for any single <i>building</i> does not exceed 400m <sup>2</sup>	17.3	<b>Restricted Discretionary Activities</b>
				There are no Restricted Discretionary Activities.
			17.4	Discretionary Activities
			C17.4.1	Site coverage that exceeds 400m² but does not exceed 600m² on sites that are less than or equal to 30 hectares and where the site coverage for any single building exceeds 400m².
			17.5	<b>Non-Complying Activities</b>
			C17.5.1	Site coverage that does not comply with the conditions for Permitted Activities or is not a Discretionary Activity.
19.0	19.1	Permitted Activities	A19.2	<b>Controlled Activities</b>
Height	A19.1.1 A19.1.2	above ground level.	A19.2.1	Except for <i>Marae buildings</i> , any <i>building</i> where the maximum <i>height</i> exceeds 6 metres but does not exceed 7.5 metres and/or where the 5 metre exterior wall <i>height</i> is exceeded, provided that chimneys may exceed the maximum <i>height</i> by up to 0.5 metres.
				Council shall reserve its control and may impose <i>conditions</i> on the following matters:
				* Reflectivity values – The level of reflectivity.

			* The area of glass.
			* Surface treatment – the materials and finish used for the exterior.
			* The width of any eave.
			* The <i>height</i> of exterior walls.
			* Design features to break up wall or roof surface areas.
			* Finish on guttering.
			* Landscaping to reduce the visibility of a <i>building</i> from the <i>lake</i> or reserves.
			* Site coverage.
			In addition to the above, Council may impose a bond to ensure satisfaction of <i>conditions</i> of consent and a charge to cover monitoring costs.
		A19.3	<b>Restricted Discretionary Activities</b>
			There are no Restricted Discretionary Activities.
		A19.4	Discretionary Activities
		A19.4.1	Any building that does not comply with the conditions for Permitted Activities or with the standards for Controlled Activities.
		A19.5	Non-Complying Activities
			There are no <i>Non-Complying Activities</i> .
20.0	Not Applicable	Not Ap	plicable
Solar Access		1	
21.0	21.1 Permitted Activities	A21.2	Controlled Activities
Reflectivity Values	A21.1.1 Any <i>building</i> where the exterior surfaces are finished, including the roof, in reflectivity values of between 0 and 37%.		There are no Controlled Activities.

	1			
			A21.3	Restricted Discretionary Activities
				There are no Restricted Discretionary Activities.
			A21.4	Discretionary Activities
			A21.4.1	Any <i>building</i> that does not comply with the <i>conditions</i> for <i>Permitted Activities</i> .
			A21.5	Non-Complying Activities
				There are no <i>Non-Complying Activities</i> .
22.0	22.1	Permitted Activities	B22.2	Controlled Activities
Viewpoints	B22.1.1	Except for Marae buildings, any building that cannot be seen from a		There are no Controlled Activities.
		viewpoint.	B21.3	<b>Restricted Discretionary Activities</b>
	Note:	The extent of the landforms which can be <i>seen</i> from each <i>viewpoint</i> is shown in the document titled 'Lakes A Zone – View Shaft Assessment, Rotorua District Council (March 1999)'. Reference to this document included as <b>Appendix 15.0 of Volume 2</b> to the Lakes A Zone should be made to assist in the determination of whether a <i>building</i> is likely to be able to be <i>seen</i> from each <i>viewpoint</i> .		There are no Restricted Discretionary Activities.
			B21.4	Discretionary Activities
			B22.4.1	Any <i>building</i> that does not comply with the <i>conditions</i> for <i>Permitted Activities</i> .
			B22.5	<b>Non-Complying Activities</b>
				There are no <i>Non-Complying Activities</i> .
23.0	23.1	Permitted Activities	A23.2	Controlled Activities
Skylines	A23.1.1	Except for Marae buildings, any building that cannot be seen against the		There are no Controlled Activities.
·		sky when viewed from a <i>lake</i> or <i>public reserve</i> .	A23.3	<b>Restricted Discretionary Activities</b>
				There are no Restricted Discretionary Activities.
			A23.4	Discretionary Activities
			A23.4.1	Any building that does not comply with the conditions for Permitted Activities.

		A23.5	Non-Complying Activities
			There are no <i>Non-Complying Activities</i> .
24.0	24.1 Permitted Activities	A24.2	Controlled Activities
Floor Levels	A24.1.1 Any habitable building where the floor level is at least 1.5 metres above		There are no Controlled Activities.
	the groundwater table.	A24.3	Restricted Discretionary Activities
		A23.4.	1 Any <i>building</i> that does not comply with the <i>conditions</i> for <i>Permitted Activities</i> .
			Council shall restrict its discretion and may impose <i>conditions</i> in respect of the following matters:
			* Whether the proposal does not comply with more than one building design rule and the cumulative <i>effect</i> of the noncompliance.
			* Whether an alternative design or location on <i>site</i> is able to address any adverse <i>effects</i> .
			* Specifying minimum floor levels.
			In addition to the above, Council may impose a bond to ensure satisfaction of <i>conditions</i> of consent and a change to cover monitoring costs.
		A24.4	Discretionary Activities
			There are no Discretionary Activities
		A24.5	Non-Complying Activities
			There are no Non-Complying Activities.

25.0 Buffers   B25.1.1   Any building not located within 10 metres of a site boundary.   B25.2   Controlled Activities.   There are no Controlled Activities.   B25.3   Restricted Discretionary Activities   B25.4   Discretionary Activities   B25.4   Discretionary Activities   B25.4   Discretionary Activities   B25.4   Any building that does not comply with the conditions for Permitted Activities.   B25.5   Non-Complying Activities   B25.4   Any activity producing radio frequency energy shall meet the recommended non-occupational limits set out in the New Zealand Standard N/S 2772.1 (1999) – Maximum Exposure Levels – 3kHz to 300 GHz at any point where any member of the public may be exposed to the source of such energy.   B25.2   Controlled Activities   Controlled Activities   Controlled Activities   B25.3   Restricted Discretionary Activities   B25.4   Discretionary Activities   B25.5   Non-Complying Activities   B25.6   Controlled Activities   B25.7   Controlled Activities   B25.8   Controlled Activities					
B25.3 Restricted Discretionary Activities   There are no Restricted Discretionary Activities.	25.0	25.1	Permitted Activities	B25.2	Controlled Activities
There are no Restricted Discretionary Activities  B25.4 Discretionary Activities  B25.4.1 Any building that does not comply with the conditions for Permitted Activities.  B25.5 Non-Complying Activities  B26.0 Permitted Activities  B26.1 Permitted Activities  Any activity producing radio frequency energy shall meet the recommended non-occupational limits set out in the New Zealand Standard NZS 2772.1 (1999) — Maximum Exposure Levels — SkHz to 300 GHz at any point where any member of the public may be exposed to the source of such energy.  B26.1 Discretionary Activities  There are no Controlled Activities  There are no Controlled Activities  There are no Discretionary Activities  There are no Discretionary Activities  There are no Discretionary Activities.  B26.1 Discretionary Activities  There are no Discretionary Activities  There are no Discretionary Activities.  B26.5 Non-Complying Activities  There are no Discretionary Activities.  B26.6 Discretionary Activities  There are no Discretionary Activities.  B26.7 Discretionary Activities  There are no Discretionary Activities.  B27.1 Permitted Activities  A27.1 Any activity that results in spill light or stray light emissions complying  There are no Controlled Activities  There are no Controlled Activities.	Buffers	B25.1.1	Any building not located within 10 metres of a site boundary.		There are no Controlled Activities.
Discretionary Activities				B25.3	<b>Restricted Discretionary Activities</b>
B25.4.1 Any building that does not comply with the conditions for Permitted Activities.					
Seffects Rules				B25.4	Discretionary Activities
There are no Non-Complying Activities.				B25.4.1	with the conditions for Permitted
EFFECTS RULES  26.0  Electromagnetic Radiation  Electromagnetic Radiation  Standard NZS 2772.1 (1999) – Maximum Exposure Levels – 3kHz to 300 GHz at any point where any member of the public may be exposed to the source of such energy.  26.1  Any activity producing radio frequency energy shall meet the recommended non-occupational limits set out in the New Zealand Standard NZS 2772.1 (1999) – Maximum Exposure Levels – 3kHz to 300 GHz at any point where any member of the public may be exposed to the source of such energy.  26.3  Restricted Discretionary Activities  There are no Restricted Discretionary Activities.  26.4  Discretionary Activities.  26.5  Non-Complying Activities  26.5  Non-Complying Activities  26.5  Any activity that does not comply with the conditions for Permitted Activities.  27.0  Spill Light or Stray  A27.1.1 Any activity that results in spill light or stray light emissions complying  There are no Controlled Activities.				B25.5	Non-Complying Activities
26.1 Permitted Activities  26.1.1 Any activity producing radio frequency energy shall meet the recommended non-occupational limits set out in the New Zealand Standard NZS 2772.1 (1999) – Maximum Exposure Levels – 3kHz to 300 GHz at any point where any member of the public may be exposed to the source of such energy.  26.4 Discretionary Activities  There are no Restricted Discretionary Activities  There are no Discretionary Activities.  26.5 Non-Complying Activities  There are no Discretionary Activities.  26.6.1 Any activity that does not comply with the conditions for Permitted Activities.  27.0 Spill Light or Stray  A27.1.1 Any activity that results in spill light or stray light emissions complying					
Electromagnetic Radiation  26.1.1 Any activity producing radio frequency energy shall meet the recommended non-occupational limits set out in the New Zealand Standard NZS 2772.1 (1999) – Maximum Exposure Levels – 3kHz to 300 GHz at any point where any member of the public may be exposed to the source of such energy.  26.3 Restricted Discretionary Activities  There are no Restricted Discretionary Activities.  26.4 Discretionary Activities  There are no Discretionary Activities.  26.5 Non-Complying Activities  26.5.1 Any activity that does not comply with the conditions for Permitted Activities.  27.0 Spill Light or Stray  A27.1.1 Any activity that results in spill light or stray light emissions complying  There are no Controlled Activities  There are no Discretionary Activities  26.5 Non-Complying Activities  26.5 Non-Complying Activities  There are no Discretionary Activities  A27.1 Any activity that does not comply with the conditions for Permitted Activities.		EFFECT	TS RULES		
Radiation  recommended non-occupational limits set out in the New Zealand Standard NZs 2772.1 (1999) – Maximum Exposure Levels – 3kHz to 300 GHz at any point where any member of the public may be exposed to the source of such energy.  26.4 Discretionary Activities  There are no Restricted Discretionary Activities  There are no Discretionary Activities.  26.5 Non-Complying Activities  26.5.1 Any activity that does not comply with the conditions for Permitted Activities.  27.0 Spill Light or Stray  A27.1.1 Any activity that results in spill light or stray light emissions complying  There are no Controlled Activities.  There are no Discretionary Activities  26.2 Controlled Activities  There are no Controlled Activities  There are no Controlled Activities.	26.0	26.1	Permitted Activities	26.2	<b>Controlled Activities</b>
Standard NZS 2772.1 (1999) – Maximum Exposure Levels – 3kHz to 300 GHz at any point where any member of the public may be exposed to the source of such energy.  26.3 Restricted Discretionary Activities  There are no Restricted Discretionary Activities.  26.4 Discretionary Activities  There are no Discretionary Activities.  26.5 Non-Complying Activities  26.5.1 Any activity that does not comply with the conditions for Permitted Activities.  27.0 Spill Light or Stray  A27.1 Any activity that results in spill light or stray light emissions complying  There are no Controlled Activities  There are no Discretionary Activities  26.2 Controlled Activities  There are no Controlled Activities  There are no Controlled Activities		26.1.1	Any activity producing radio frequency energy shall meet the		There are no Controlled Activities.
to the source of such energy.  26.4 Discretionary Activities  There are no Discretionary Activities.  26.5 Non-Complying Activities  26.6.1 Any activity that does not comply with the conditions for Permitted Activities.  27.0 Permitted Activities  A27.1.1 Any activity that results in spill light or stray light emissions complying  There are no Controlled Activities  A27.1.1 There are no Controlled Activities.	Radiation		Standard NZS 2772.1 (1999) – Maximum Exposure Levels – 3kHz to 300 GHz at any point where any member of the public may be exposed	26.3	<b>Restricted Discretionary Activities</b>
There are no Discretionary Activities.  26.5 Non-Complying Activities 26.5.1 Any activity that does not comply with the conditions for Permitted Activities.  27.0 27.1 Permitted Activities Spill Light or Stray A27.1.1 Any activity that results in spill light or stray light emissions complying There are no Discretionary Activities  26.5 Non-Complying Activities  26.5.1 Any activity that does not comply with the conditions for Permitted Activities.  There are no Discretionary Activities  26.5.1 Any activity that does not comply with the conditions for Permitted Activities.					
26.5 Non-Complying Activities  26.5.1 Any activity that does not comply with the conditions for Permitted Activities.  27.0 Permitted Activities  27.1 Permitted Activities  A27.1.1 Any activity that results in spill light or stray light emissions complying  There are no Controlled Activities.				26.4	Discretionary Activities
26.5.1 Any activity that does not comply with the conditions for Permitted Activities.  27.0 27.1 Permitted Activities  Spill Light or Stray A27.1.1 Any activity that results in spill light or stray light emissions complying  There are no Controlled Activities.					2
with the conditions for Permitted Activities.  27.0  27.1  Permitted Activities  A27.1.1 Any activity that results in spill light or stray light emissions complying  There are no Controlled Activities.				26.5	Non-Complying Activities
Spill Light or Stray A27.1.1 Any activity that results in spill light or stray light emissions complying There are no Controlled Activities.				26.5.1	with the conditions for Permitted
	27.0	27.1	Permitted Activities	A27.2	Controlled Activities
		A27.1.1			
			with the following condition:		

		1	1	
A27.1.2	<ol> <li>Any direct artificial illumination shall not exceed ten (10) <i>lux</i> when measured at the nearest <i>site</i> boundary.</li> <li>Illuminance levels shall be measured vertically and horizontally in accordance with professional illumination engineering practice.</li> <li>Any activity that results in glare complying with the following <i>condition</i>:</li> <li>Lighting shall be aimed no higher than 30° below the horizontal and shall be aimed, hooded or screened, to minimise glare.</li> </ol>	A27.4 A27.5 A27.5.1	Restricted Discretionary Activities  There are no Restricted Discretionary Activities.  Discretionary Activities  There are no Discretionary Activities.  Non-Complying Activities  Any activity that does not comply with the conditions for Permitted Activities.	
28.0 28.1	Permitted Activities	28.2	Controlled Activities	
Noise 28.1.1	Activities complying with the following condition:  1. The provisions of Appendix 5 of Volume 3 of the Lakes A Zone.	28.2.1	The noise generated at the time of the forest harvesting that exceeds the levels specified in Appendix 5 of Volume 2, of the Lakes A Zone, provided that the machinery used has mufflers and silencers installed and is operated in accordance with the manufacturers' specifications.  Council shall reserve its control and may impose conditions on the following matters:  * Staging, the time of day, season and weather conditions when specified aspects of harvesting can take place.  * Specifying the on-site location and design of log handling and static noise areas in relation to site boundaries.  In addition to the above, Council may impose a bond to ensure satisfaction of conditions of consent and a charge to cover monitoring costs.  Restricted Discretionary Activities  There are no Restricted Discretionary Activities.	

		28.4	<b>Discretionary Activities</b>
			Any Activity that does not comply with the <i>conditions</i> for <i>Permitted Activities</i> or is not a <i>Controlled Activity</i> .
		28.5	<b>Non-Complying Activities</b>
			There are no <i>Non-Complying Activities</i> .
29.0	29.1 Permitted Activities	B29.2	<b>Controlled Activities</b>
Traffic Generation	B29.1.1 Traffic Generation complying with any of the following conditions:		There are no Controlled Activities.
	1. It is generated from up to two houses per site; or	B29.3	<b>Restricted Discretionary Activities</b>
	2. It is generated from <i>commercial vehicle movement</i> associated with conservation, agriculture and forestry; or		There are no Restricted Discretionary Activities.
	3. It is generated from a <i>Marae</i> ; or	B29.4	<b>Discretionary Activities</b>
	4. It is generated from <i>public reserves</i> ; or	B29.4.1	Traffic Generation that does not
	5. The number of <i>vehicle movements</i> does not exceed 12 <i>vehicle movements</i> per day from any <i>site</i> , averaged over a <i>week</i> , provided that,		comply with the <i>conditions</i> for a <i>Permitted Activity</i> .
	for the purpose of assessing compliance with this condition, when an activity occurs on a <i>site</i> on which <i>house(s)</i> are also located, each <i>house</i> shall be deemed to generate 6 <i>light vehicle movements</i> per day.		For the purpose of assessing compliance with this Rule, when an activity occurs on a <i>site</i> on which <i>house(s)</i> are also located each <i>house</i> shall be deemed to generate 6 <i>light vehicle movements</i> per day.
		B29.5	<b>Non-Complying Activities</b>
			There are no Non-Complying Activities.
	INFRASTRUCTURE AND UTILITY RULES		
30.0	30.1 Permitted Activities	30.2	<b>Controlled Activities</b>
On-site Carparking	30.1.1 Any activity complying with the following <i>condition</i> :		There are no Controlled Activities.
and Turning	1. The on-site carparking and manoeuvring provisions of	30.3	<b>Restricted Discretionary Activities</b>
	<b>Appendix F</b> that is part of <b>Rule 1.1</b> of the Lakes A Zone (the full text version).		There are no Restricted Discretionary Activities.

			30.4	Discretionary Activities
			30.4.1	Any Activity that does not comply with the <i>conditions</i> for <i>Permitted Activities</i> .
			30.5	Non-Complying Activities
				There are no Non-Complying Activities.
31.0	31.1	Permitted Activities	31.2	Controlled Activities
Vehicle Crossings	31.1.1	Vehicle Crossings - Light Vehicles		There are no Controlled Activities.
G		Any activity involving light vehicle movements to or from any road	31.3	<b>Restricted Discretionary Activities</b>
		complying with the following <i>condition</i> unless <b>Rules 31.1.4 or 31.1.5</b> apply:  1. There shall be a <i>vehicle</i> crossing provided to each <i>site</i> that is	31.3.1	Except for <i>vehicle</i> crossings on State Highways, any activity that does not comply with the <i>vehicle</i> crossing
		formed, drained, constructed and sealed in accordance with Plan No. RD22 (Refer <b>Appendix 3.0 of Volume 2</b> of the Lakes A		conditions for Permitted Activities
		Zone).		Council shall restrict its discretion and may impose <i>conditions</i> in
	31.1.2	Vehicle Crossings – Commercial Vehicles		respect of the following matters:
		Any activity involving <i>commercial vehicle movements</i> to or from a low volume or <b>low speed sealed</b> <i>road</i> complying with the following <i>condition</i> :		* The width and shape of accessways and the adjoining <i>road</i> .
		1. There shall be a <i>vehicle</i> crossing provided to each <i>site</i> that is formed, drained, constructed and sealed in accordance with Plan		* Sight distances in either direction.
		No. RD23. (Refer <b>Appendix 3.0 of Volume 2</b> of the Lakes A Zone).		* The nature and characteristics of traffic generated and the
	31.1.3	Vehicle Crossings – Commercial Vehicles		timing of traffic flows.
		Any activity involving <i>commercial vehicle movements</i> to or from a high volume or <b>high speed sealed</b> <i>road</i> complying with the following <i>condition</i> :		* The safety of pedestrians or cyclists.
		1. There shall be a <i>vehicle</i> crossing provided to each <i>site</i> that is formed, drained, constructed and sealed in accordance with Plan No. RD24. (Refer <b>Appendix 3.0 of Volume 2</b> of the Lakes A Zone).		In addition to the above, Council may impose a bond to ensure satisfaction of <i>conditions</i> of consent and a charge to cover monitoring costs.
	31.1.4	Vehicle Crossings - Unsealed Local Road		
		Any activity involving any <i>vehicle movements</i> to or from an unsealed local <i>road</i> complying with the following <i>conditions</i> :		

	1			
	31.1.5	1. There shall be a metalled <i>vehicle</i> crossing provided to each <i>site</i>		Discretionary Activities
	31.1.6	that is otherwise formed, drained and constructed in accordance with the requirements for sealed crossings.  Vehicle Crossings - Any Activity From a State Highway.	31.4.1	Any activity from a State Highway that does not comply with the <i>conditions</i> for <i>Permitted Activities</i> .
	31.1.0		31.5	Non-Complying Activities
				There are no Non-Complying
	1. There shall be a metalled <i>vehicle</i> crossing provided to each <i>site</i> that is formed, drained and constructed and sealed in accordance with the standards of the Road Controlling Authority.		Activities.	
32.0	32.1	Permitted Activities	32.2	Controlled Activities
Private Roads and	32.1.1	Any activity complying with the following condition:		There are no Controlled Activities.
<b>Private Ways</b>		1. The requirements for <i>Private Roads</i> or <i>Private Ways</i> for <i>Permitted Activities</i> as set out in <b>Appendix 10.0 of Volume 2</b> of the Lakes A Zone.		<b>Restricted Discretionary Activities</b>
			32.3.1	Private Roads or Private Ways that do not comply with the conditions for Permitted Activities, but comply with the standards for Restricted Discretionary Activities set out in Appendix 10.0 of Volume 2 of the Lakes A Zone.  Council shall restrict its discretion and may impose conditions in respect of the following matters:
				* Topography of the <i>land</i> .
				* The nature and characteristics of traffic generated and the timing of traffic flows.
				* Safety of pedestrians and cyclists.
			32.4	Discretionary Activities
			32.4.1	Any Activity that does not comply with the standards for <i>Restricted Discretionary Activities</i> set out in <b>Appendix 10.0 of Volume 2</b> of the Lakes A Zone.

			32.4.2 32.5	Any Activity that complies with the standards for <i>Discretionary Activities</i> set out in <b>Appendix 10.0 of Volume 2</b> of the Lakes A Zone.  Non-Complying Activities  There are no <i>Non-Complying Activities</i> .
33.0	33.1	Permitted Activities	33.2	<b>Controlled Activities</b>
Roads	33.1.1	Maintenance and upgrading of the existing formation of existing <i>roads</i> complying with the following <i>condition</i> :	33.3	There are no <i>Controlled Activities</i> . <b>Restricted Discretionary Activities</b>
		1. Notwithstanding the <i>vehicle</i> crossing <b>Rule</b> 31.1.5 and notwithstanding the <i>hard surface</i> rule ( <b>Rule</b> 11.0 of this <b>Volume</b> ( <b>Volume</b> 1), the <i>hard surface coverage</i> on public <i>roads</i> not exceeding 350mm per metre width of <i>road</i> .	33.3.1	Construction of new <i>road</i> formations or realignment of existing <i>road</i> formations.
		Note: A 20 metre <i>road</i> reserve may have a 7 metre formed sealed carriageway and shoulder.		Council shall restrict its discretion and may impose <i>conditions</i> in respect of the following matters:
		<b>Note</b> : If it is intended to transfer a <i>private road</i> to a Road Controlling Authority, the system must comply with the <i>conditions</i> of Asset Transfer of the Road Controlling Authority concerned.		* Whether the hard surface coverage on public roads, excluding intersections, exceeds 350mm per metre width of road; and
				* Whether they are designed and constructed with a design life of a minimum of 25 years, except for <i>vehicle</i> paving surfaces which may be designed for resurface treatment in 12 year stages; and
				* Whether they are designed and constructed in accordance with <b>Appendix 2.0</b> Criteria and Standards for Public Roads (Refer <b>Volume 2</b> of the Lakes A Zone); and

			Note:	* Whether stormwater can be managed without increasing flows into a <i>lake</i> .  In addition to the above, Council may impose a bond to ensure satisfaction of <i>conditions</i> of consent and a charge to cover monitoring costs.  If it is intended to transfer a <i>private road</i> to a Road Controlling Authority, the system must comply
				with the <i>conditions</i> of Asset Transfer of the Road Controlling Authority concerned.
I			33.4	Discretionary Activities
			33.4.1	Maintenance of existing <i>road</i> formations or the construction of new <i>road</i> formations that does not comply with the <i>conditions</i> for <i>Permitted Activities</i> or the standards for <i>Restricted Discretionary Activities</i> .
			33.4.2	Buildings and structures on roads.
			33.5	Non-Complying Activities
				There are no <i>Non-Complying Activities</i> .
34.0	34.1	Permitted Activities	34.2	<b>Controlled Activities</b>
Potable Water	34.1.1	Water supply systems complying with the following conditions:		There are no Controlled Activities.
Supply		1. Every <i>habitable building</i> shall be provided with a potable water	34.3	<b>Restricted Discretionary Activities</b>
		<ul><li>supply system and either:</li><li>a) At the time of applying for a Building Consent, evidence shall be supplied that the on-site potable water supply</li></ul>		There are no Restricted Discretionary Activities.
		complies with section 14(3)(a) and (b) of the <i>RMA</i> ; or	34.4	<b>Discretionary Activities</b>
		b) There shall be a connection to an operational private or public <i>community water supply</i> system that meets the <i>conditions</i> for a <i>Permitted Activity</i> .	34.4.1	Any Activity that does not comply with the <i>conditions</i> for <i>Permitted Activities</i> .

34.1.2 Note:	<ol> <li>Operational private or public <i>community water supply</i> systems complying with the following <i>conditions</i>:</li> <li>The <i>water</i> supply system has capacity for fire protection purposes in accordance with the Fire Service Code of Practice within any Gazetted Fire District; and</li> <li>The system is designed and constructed for a functional life of a minimum of 50 years; and</li> <li>The system is constructed to prevent leakage of <i>water</i> and easy connection for service connection fittings; and</li> <li>Each <i>site</i> has practicable access to enable connection to the system; and</li> <li>The system delivers to every <i>habitable building</i> a minimum of 20 metre head and 30 litres per minute.</li> <li>If it is intended to transfer a private <i>community water supply</i> system to a Utility Operator, the system must comply with the <i>conditions</i> of Asset Transfer of the Utility Operator concerned.</li> </ol>	There are no Non-Complying Activities.  Note: An applicant is advised that non-compliance with regional rules or where a water permit has not been obtained for a private or public community water supply system, will need to be addressed with Environment BOP.
35.0 35.1	Permitted Activities	35.2 Controlled Activities
Collection and Disposal of Stormwater	All buildings and all hard surfaces (including all driveways), shall be provided with a stormwater collection and disposal system within the site complying with the following conditions:  1. It is designed to accommodate at least a 10% AEP storm event by:  a) Soakage; b) Vegetated swales; c) Ponding; d) Wetlands; and  2. Surface water does not enter habitable buildings from a 2% AEP storm event; and  3. Where the system uses pipes that: a) accessible inspection chambers are provided at all changes of grade and direction; and b) self cleansing velocities are maintained; and c) the system has a functional design life of 50 year.	There are no Controlled Activities.  35.3 Restricted Discretionary Activities  35.3.1 Any system intended for the collection and disposal of stormwater from buildings and hard surfaces not within the site.  Council shall restrict its discretion and may impose conditions in respect of the following matters:  * Whether the system is designed to accommodate at least a 10% AEP storm event by:  (a) Soakage;  (b) Vegetated swales;  (c) Ponding;  (d) Wetlands; and

	Note:	If it is intended to transfer a private stormwater collection and disposal system to a Utility Operator, the system must comply with the conditions of Asset Transfer of the Utility Operator concerned.		* Whether surface water from a 2% AEP storm event will enter any habitable buildings; and  * Where the system uses pipes that:  (a) Accessible inspection chambers are provided at all changes of grade and direction; and  (b) Self cleansing velocities are maintained; and  (c) The system has a functional design life of 50 years.  * Any effect on land stability or from stormwater flows on neighbouring properties.  In addition to the above, Council may impose a bond to ensure satisfaction of conditions of consent and a charge to cover monitoring costs.	
			Note:	An applicant is advised that non-compliance with regional rules or where a permit has not been obtained for a stormwater <i>discharge</i> will need to be addressed with Environment Bay of Plenty.	
			35.4	Discretionary Activities	
				There are no Discretionary Activities.	
			35.5	Non-Complying Activities	
			35.5.1	Any Activity that does not comply with the <i>conditions</i> for <i>Permitted Activities</i> or is not a <i>Restricted Discretionary Activity</i> .	

Doc No: RDC-128688 – 28 June 2010 37 File No: 65-12-020

#### 36.0

# Sewage Collection and Disposal

## **36.1** Permitted Activities

- 36.1.1 Sewage collection and disposal systems complying with the following *conditions*:
  - 1. Every *habitable building* shall be provided with a sewage collection and disposal system and either:
    - There shall be an on-site sewage collection and disposal system (that may include a separate grey water disposal system) that complies with the regional rules or a regional consent is held; or
    - b) There shall be a connection to an operational community sewage collection and disposal system that meets the *conditions* for a *Permitted Activity*.
  - 2. Operational private or public community sewage disposal systems designed to cater for minimum flows of 220 litres per head per day and a peak factor of four complying with the following *conditions*:
    - Each site has practicable access to enable connection to the system; and
    - b) The system is designed and constructed to eliminate the ingress of stormwater and ground *water* and also avoids the occurrence of system surcharging or overflows; and
    - c) The reticulation system is designed so that each *site* is provided with a minimum 100mm diameter connection to a minimum of 500mm inside the *site* boundary and at a depth capable of servicing all *habitable buildings* on the *site*; and
    - d) Accessible inspection chambers are provided at all changes of grade, direction and pipe size; and
    - e) That self-cleansing velocities are maintained within reticulation systems; and
    - f) The reticulation and pumping system be designed and constructed to allow the passing of 75mm solids; and
    - g) The reticulation and disposal system is designed and constructed for a minimum functional life of 50 years, except for electrical and mechanical equipment which may be designed and constructed for a functional life of 15 years.

#### **36.2** Controlled Activities

There are no Controlled Activities.

# **36.3** Restricted Discretionary Activities

36.3.1 Private sewage pumping stations.

Council shall restrict its discretion and may impose *conditions* in respect of the following matters:

- \* Whether private sewage reticulation systems are not able to *discharge* via gravity.
- \* Whether ownership and responsibility of the private sewage pumping station relating to the design, maintenance and operational procedures is to be registered on the *land* title.

In addition to the above, Council may impose a bond to ensure satisfaction of *conditions* of consent and a charge to cover monitoring costs.

## **36.4** Discretionary Activities

36.4.1 Activities that do not comply with the *conditions* for *Permitted*Activities or the standards for Restricted Discretionary Activities.

Note: An applicant is advised that noncompliance with regional rules or where a permit has not been obtained for a *discharge* from a private or public community sewage disposal system, will need to be addressed with Environment Bay of Plenty.

#### **36.5** Non-Complying Activities

There are no *Non-Complying Activities*.

	Note:	If it is intended to transfer a private sewage collection and disposal system to a Utility Operator, the system must comply with the <i>conditions</i> of Asset Transfer of the Utility Operator concerned.			
37.0	37.1	Permitted Activities	A37.2	Controlled Activ	vities
Electricity and	A37.1.1	Above ground utilities complying with the following condition:		There are no Con	ntrolled Activities.
Telecommunication Lines	A37.1.2	1. Existing electric lines, including support <i>structures</i> for these lines, and lines defined by Section 2(1) and (1A) of the Telecommunications Act 1987, where the lines are above ground and the activity involves the operation, maintenance, replacement, upgrading (including increases in voltage and/or capacity), resiting or repositioning of existing above ground services (including their foundations), within a three dimensional corridor over the entire length of a line existing as at <b>the time this </b> <i>Plan</i> <b>was Publicly Notified</b> (13 May 2000) consisting of the	A37.3	Restricted Activities	Discretionary
			A37.3.1	lines, including and existing a defined by Sec	re ground <b>electric</b> g support <i>structures</i> , above ground lines ction 2(1) and (1A) ommunications Act
		following dimensions:  a) <b>Corridor</b> <i>height</i> : the greater of either 10 metres above <i>ground level</i> or the <i>height</i> of the existing support <i>structures</i> including conductors; and		10 metres existing including	neight exceeds either s or the height of the support structures conductors; and
		b) Corridor width: the maximum width of the existing support structures including conductors.  The height in (a) above may be exceeded by up to 4 metres for earth wires, earth peaks and lightning rods.  Below ground electricity and telecommunication lines complying with the conditions for Permitted Activities in Rules 2.0, 3.0 and 5.0.		width	s with the corridor for <i>Permitted</i>
				and may imp	restrict its discretion pose conditions in
				• Whether to a viewpoi	ollowing matter: the visual <i>effects</i> on <i>int</i> can be avoided, or mitigated.
				may impose satisfaction	the above, Council a bond to ensure of <i>conditions</i> of a charge to cover ts.
			A37.4	Discretionary	Activities
			A37.4.1	the condition	do not comply with as for <i>Permitted</i> is not a <i>Restricted Activity</i> .

		A37.4.2 Activities that do not comply with the <i>conditions</i> for <i>Permitted Activities</i> in <b>Rules 2.0, 3.0 and 5.0 A37.5 Non-Complying Activities</b> There are no <i>Non-Complying Activities</i> .
38.0	38.1 Permitted Activities	D38.2 Controlled Activities
Subdivision Rules		There are no Controlled Activities.
For The Management Areas		D38.3 Restricted Discretionary Activities
		D38.3.1 Subdivision complying with the following standards:  1. Each site shall have a minimum area of at least 40 ha; and  2. Each site shall contain a building platform of 250m² that complies with the conditions for building platforms as a Permitted Activity (Refer Rule 6.0) and that would not necessitate the disturbance of indigenous vegetation or that any land use consent required or any disturbance of indigenous vegetation shall have been obtained; and  3. Each site shall be able to accommodate a building with a total height of 6 metres above ground level; and

	(a) That cannot be seen from a viewpoint; and  (b) So that no part of the building would be seen against the sky when viewed from a lake or a public reserve; and  4. Each site shall at the time of subdivision comply with the conditions for hard surface coverage as a Permitted Activity. (Refer Rule 11.0); and  5. The Standards of Rule 40.3.  Council shall restrict its discretion and may impose conditions in respect of the matters set out in Rules RD38.1 and Rule 38.2.  D38.4 Discretionary Activities  There are no Discretionary Activities.  D38.5 Non-Complying Activities  D38.5.1 Subdivision that does not comply with the standards for Restricted Discretionary Activities.
 39.1. Permitted Activities 39.1.1 Subdivision is not a Permitted Activity.	39.2 Controlled Activities  There are no Controlled Activities.  39.3 Restricted Discretionary Activities  Notwithstanding any other subdivision rule:  39.3.1 Subdivision for Roads  Subdivision to create sites for

The hard surface coverage 1. shall comply with the Permitted Activity conditions for roads; and The matters specified in Appendix 2.0 of Volume 2 of the Lakes A Zone. Council shall restrict its discretion and may impose conditions in respect of the following matters: Vesting of the *land* in the Roading appropriate Authority. The standard of formation in relation to the function of the road and traffic characteristics in accordance with the standards specified in Appendix 2.0 of Volume 2 of the Lakes A Zone. 39.3.2 Subdivision for Private Roads and Private Ways Subdivision to create sites for private roads and private ways complying with the following standards: 1. The matters specified in Appendix 10.0 Volume 2 of the Lakes A Zone. Council shall restrict its discretion and may impose conditions in respect of the following matter: The standard of formation in relation to the function of the private road and private ways in accordance with the specified standard Appendix 10.0 of Volume 2 of the Lakes A Zone.

**Subdivision for Reserves** 39.3.3 Subdivision to create sites for reserves complying with the following standard: 1. No *buildings* shall be erected. Council shall restrict its discretion and may impose conditions in respect of the following matters: Nominating the purpose of the reserve. Vesting of the reserve in the appropriate management authority. 39.3.4 Subdivision for **Boundary** Adjustments Boundary Adjustments between existing sites complying with the following standards: 1. The *sites* shall be abutting; and 2. There shall be no additional Certificates of Title created before and after subdivision; and 3. Any site created shall comply with the standards for the relevant Management Area or the degree of non-compliance with those standards shall not be increased before and after the subdivision; and 4. Each site created after the boundary adjustment shall be able to meet the conditions for building platforms as Permitted Activities (refer **Rule 6.0**); and 5. Each site created after the boundary adjustment shall be able to meet the site coverage

requirements for the relevant management area (refer Rule 17.0) or the degree of noncompliance with those rules shall not be increased; and The Standards of Rule 40.3. (a) The stopping or closing or a road; and (b) The creation of a separate certificate of title under the Public Works Act 1981, or under the Local Government Act 1974, or by way of survey office plan, or under any previous enactment for land severance purposes and where such sites have an area of less than 5 hectares and are not being used for a public work or network utility; and (c) Where there is no building platform that could comply with the conditions for building platforms as a Permitted Activity (Refer Rule **6.0**). Council shall restrict its discretion and may impose conditions in respect of the following maters: \* Limits on the area of *land* involved in the boundary adjustment to ensure: - Boundaries are in practical locations. Sitecoverage requirements can be met.

- The degree of noncompliance is not increased. Complying building platforms ensured and where necessary nominated. Complying building platforms ensured and where necessary nominated. **Subdivision for Network Utilities** 39.3.5 Subdivision to create sites for network utilities complying with the following standards: Each site shall contain a *building platform* that: (a) Complies with the conditions for building platforms as a Permitted Activity (refer Rule 6.0); and (b) Can be located so that buildings cannot be seen from a viewpoint; and (c) Would not necessitate the disturbance indigenous vegetation or that a land use consent required for any disturbance of indigenous vegetation shall have been obtained. The General Subdivision Standards in Rule 40.3.1(1-6). Council shall restrict its discretion and may impose conditions in respect of the following matters:

\* The size and shape of the *site*. The location of building platforms away from skylines, ridgelines and viewpoints. \* The size and placement of buildings. \* Controlling the disturbance of indigenous vegetation. Controlling *earthworks*. Where required for a particular network utility, the provision of any relevant services as listed in the General Subdivision Standards in Rule 40.3.1(1-12). 39.4 **Discretionary Activities** 39.4.1 Subdivision to create sites for roads, private roads and private ways, network utilities or reserves that do not comply with the for Restricted standards Discretionary Activities. 39.5 **Non-Complying Activities** 39.5.1 Subdivision for Boundary Adjustments that does not comply with the standards for Restricted Discretionary Activities.

Doc No: RDC-128688 – 28 June 2010 46 File No: 65-12-020

# 40.0 General Subdivision

# 40.3 General Standards for Subdivision as a Restricted Discretionary or Discretionary Activity

40.3.1 In addition to all preceding subdivision rules the following standards and terms shall apply to all subdivisions in all Management Areas in the Lakes A Zone.

# Standards applicable to all subdivision:

#### 1. On-Site Access

It shall be demonstrated that access can be provided to land within any nominated building platform clear of:

- (a) Any riparian area.
- (b) Any ephemeral watercourse.
- (c) Any land within the 2% AEP Lake Flood Level.
- (d) Any land with slopes exceeding 24°.

## 2. Site Boundaries

The boundaries of any site shall follow landform features to enable practical land management.

## 3. Management Area Boundaries

The boundary of any *site* forming the boundary between a Settlement Management Area and any Sensitive Rural Management Area shall be placed so as to allow reasonable vehicular access along the base or top of any hill face steeper than 15° in the non-settlement area, unless the hill face is, or is to be, a reserve.

#### 4. Earthworks

Any land use consent required for any earthworks to be carried out as part of the subdivision shall have been obtained.

In the case of *Restricted Discretionary Activities*, Council shall restrict its discretion and impose *conditions* in respect of the following matters:

- \* Location and size of building platforms.
- \* Location of site boundaries.
- \* The location on-site, the extent, staging, time of day, season and weather conditions under which earthworks can be undertaken.

#### 5. Bond

A bond may be imposed to ensure satisfaction of any *condition(s)* of consent.

## 6. **Monitoring**

Conditions may be imposed to:

- (a) Monitor the performance of any *condition* of consent; or
- (b) To impose a specific charge to cover monitoring costs.

# 7. Sewage Disposal

For each *site* containing a *building platform*; either:

- (a) It shall be demonstrated that each *site* is capable of supporting an on-*site* effluent disposal system that meets the sewage disposal *Permitted Activity conditions* for such systems; or
- (b) Each *site* shall be provided with a connection to an operational private or public community sewage disposal system that meets the sewage disposal *Permitted Activity conditions* for such systems; and

Doc No: RDC-128688 – 28 June 2010 47 File No: 65-12-020

In the case of *Restricted Discretion Activities*, Council shall restrict its discretion and impose *conditions* in respect of the following matter:

\* The Matters set out in Rule 36.1.1.2.

### 8. Water Supply

For each site containing a building platform; either

- (a) It shall be demonstrated that each *site* has available a potable *water* supply from a nominated source; and
- (b) Where the nominated supply is an operational private or public *community water supply* system, and that system complies with the *conditions* for a *Permitted Activity*, there shall be a connection to the system provided at the boundary of each *site*.

In the case of Restricted Discretion Activities, Council shall restrict its discretion and impose conditions in respect of the following matter:

\* The Matters set out in **Rule 34.1.1. and 34.1.2.** 

#### 9. Stormwater

The design of the subdivision shall make provision for the anticipated requirements for the collection and disposal of stormwater for each *site*, and access to it, to accommodate any *building* or *hard surface* that would be permitted.

In the case of Restricted Discretionary Activities, Council shall restrict its discretion and impose conditions in respect of the following matter:

\* The Matters set out in **Rule 35.1.1.** 

## 10. Access and Vehicle Crossings

Each site shall be provided with access to a road or private road or private way.

Where the location of an access is either confined by *site* boundaries or limited for traffic safety reasons, a **vehicle crossing** shall be provided in accordance with the *Permitted Activity* rules for *vehicle* crossings.

In the case of Restricted Discretionary Activities, Council shall restrict its discretion and impose conditions in respect of the following matter:

\* The Matters set out in **Rule 31.1.** 

## 11. Private Roads and Private Ways

Any private road or private way shall be provided in accordance with the relevant rules for Private roads and Private Ways.

In the case of Restricted Discretionary Activities, Council shall restrict its discretion and impose conditions in respect of the following matter:

\* The Matters set out in **Appendix 10.0** of **Volume 2** of the Lakes A Zone.

#### 12. Roads

Any road shall be provided in accordance with the relevant rules for roads and shall be provided with a street naming sign.

In the case of Restricted Discretionary Activities, Council shall restrict its discretion and impose conditions in respect of the following matter.

\* The Matters set out in **Rule 33.1.1** and **Appendix 2.0** of **Volume 2** of the Lakes A Zone.

#### 13. Esplanade Reserves

(a) Where an *esplanade reserve* or *strip* is to be taken adjacent to a *lake* with a controlled level, the esplanade instrument shall be measured from the edge of the *water* when the *lake* is at its maximum permitted operating level. It shall not be assumed that *lakes* are level (flat), and the actual edge of the *water* when the *lake* is as its maximum operating level shall be determined by survey.

Note: The maximum operating level (Moturiki Datum) of Lake Okareka at its outlet (set in the year 2000) is 353.90 metres.

- (b) On the creation of *sites* **under 4 ha** adjoining:
  - \* Lakes over 8 ha; or
  - \* Rivers over 3 metres within or adjacent to the Tarawera and Okareka Settlement or Bush Settlement Areas; or
  - \* The Wairoa River where it is over 3 metres wide:

20 metre esplanade reserves shall be required on all margins. Any esplanade strip already present may be converted to an esplanade reserve in conformity with this rule.

In the case of Restricted Discretionary Activities, Council shall restrict its discretion and impose conditions in respect of the following matter:

- \* Where an esplanade reserve is required that exceeds 20 metres, regard shall be had to Policy P15.2 and matters relating to compensation.
- (c) On the creation of *sites* **under 4 ha adjoining** *rivers* **over 3 metres** wide, except as identified in **Rule 40.3.1.13(b)**, *esplanade strips* not less than 5 metres wide shall be created on both sites. Where an *esplanade reserve strip* exceeds 5 metres, the widths shall be determined by:
  - \* Natural Processes
  - \* Existing indigenous vegetation
  - \* Topography
  - \* Buffering function
  - \* Practicality
  - \* Access requirements
  - \* Indigenous fauna present

In the case of Restricted Discretionary Activities, Council shall restrict its discretion and impose conditions in respect of the following matter:

- \* Where an esplanade reserve is required that exceeds 20 metres, regard shall be had to Policy P15.2 and matters relating to compensation.
- (d) On the creation of *sites* under 4 ha adjoining permanently flowing *rivers* less than 3 metres wide within the Tarawera and Okareka Settlement and Bush Settlement Areas, reserves of not less than 5 metres wide shall be created on both sides. Where a reserve exceeds 5 metres, the width shall be determined by:
  - \* Natural Processes
  - \* Existing indigenous vegetation
  - \* Topography
  - \* Buffering function
  - \* Practicality
  - \* Access requirements
  - \* Indigenous fauna present

In the case of Restricted Discretionary Activities, Council shall restrict its discretion and impose conditions in respect of the following matter:

\* Where an esplanade reserve is required that exceeds 20 metres, regard shall be had to Policy P15.2 and matters relating to compensation.

## 14. Land Improvement Agreements

- (e) Where a *LIA* (Land Improvement Agreement) already exists in situations identified in **Rule 40.3.1.13(b)**, *esplanade reserves* will be required in accordance with that rule; and
  - \* Where the area retired under the *LIA* (Land Improvement Agreement) is less than 20 metres wide the *esplanade reserve* required will be 20 metres;
  - \* Where the area retired is more than 20 metres wide the *esplanade reserve* will:
    - Have a similar width unless there are exceptional circumstances, but may exclude areas identified within the *LIA* (Land Improvement Agreement) as being available for productive uses; or
    - Be 20 metres wide with the balance protected by an alternative protective instrument.

In the case of Restricted Discretionary Activities, Council shall restrict its discretion and impose conditions in respect of the following matter:

\* Where an esplanade reserve is required that exceeds 20 metres, regard shall be had to Policy P15.2 and matters relating to compensation.

# 40.4 Discretionary Activities

40.4.1 Subdivision that does not comply with the General Standards for Subdivision 2, 7, 8, 9, 10, 11, 12 and 14 as Restricted Discretionary Activities.

# 40.5 Non-Complying Activities

40.5.1 Subdivision that does not comply with the General Standards for Subdivision 1, 3, 4, and 13 as Restricted Discretionary Activities.

41.0	41.2	General Standards for Land Use and Subdivision as a controlled or Limited Discretionary	Activity			
Consultation with Tangata Whenua	41.2.1	In addition to all preceding rules, the following standards and terms shall apply to all Controlled and <i>Limited Discretionary Activity</i> applications and applies in All Management Areas within the Lakes A Zone.				
		Standards applicable to all Controlled and Limited Discretionary Activities.				
		15. At the time of lodgement of any application for Resource Consent, the application shall be referred to nominated Tangata Whenua representative of the hapu holding Mana Whenua status for the <i>site</i> that is the subject of the application.				
	41.3	41.3 General Standards for Land Use and Subdivision as a Discretionary or Non-Complying Activity				
	41.3.1	In addition to all preceding rules, the following standards and terms shall apply to all Resource Consent applications, and applies in All Management Areas within the Lakes A Zone.				
		Standards applicable to all Discretionary and Non-Complying Activities.				
		Prior to the lodgement of any application for Resource Consent, consultation shall be required with nominated Tangata Whenua representatives of the hapu holding Mana Whenua status for the <i>site</i> that is the subject of the application				
43.0	43.1	Permitted Activities	A43.2	Controlled Activities		
Tangata Whenua	A43.1.1	Buildings that are used for marae purpose and ten (10) kaumatua flats and complying with the following conditions:		There are no Controlled Activities.		
Structure Plans	71.5.1.1		A43.3	Restricted Discretionary Activities		
* Approved Structure Plan For Site 13, Lot 3 DPs		(a) Site coverage of buildings that does not exceed 1650m²; and	A43.3.1	Buildings that are used for marae purposes and/or ten (10) kaumatua flats that do not comply with the conditions for Permitted Activities.		
19146		and utility services and subdivision rules as indicated in the Tangata Whenua Structure Plan <b>Rule Table TW43.1.1</b> for Site 13, Lot 3 DPs 19146.		Council shall restrict its discretion and may impose <i>conditions</i> in respect of the matters contained in <b>RD43.1</b> and <b>RD43.2</b> .		
			A43.4	Discretionary Activities		
				There are no Discretionary Activities.		
			A43.5	Non-Complying Activities		
			A43.5.1	Buildings used for purposes that are not listed as Permitted or Restricted Discretionary Activities.		
* Structure Plan			B43.2	Controlled Activities		
For Site 20, Rotomahana Parekarangi 6J3B4	B43.1.1 <i>Buildings</i> that are used for <i>tourist accommodation</i> as defined in <b>Section 10</b> of this <i>Plan</i> and papakainga complying with the following <i>conditions</i> :			There are no Controlled Activities.		
		(a) Site coverage of buildings that does not exceed 2700m²; and				

(b) Location of *buildings* on *site* – location of *buildings* on *site* in accordance with an Approved Structure Plan (refer Planning Map 5 – Tangata Whenua Structure Plan Site 20); and

(c) Links to Other Rules – Compliance with activity, *building* design, *effects*, infrastructure and utility services and subdivision rules as indicated in the Tangata Whenua Structure Plan **Rule Table TW43.1.2** for Site 20, Rotomahana Parekarangi 6J3B4.

# **B43.3** Restricted Discretionary Activities

B43.3.1 *Buildings* that are used for *tourist accommodation* as defined in **Section 10** of this *Plan* and papakainga that do not comply with the *conditions* for *Permitted Activities*.

Council shall restrict its discretion and may impose *conditions* in respect of the matters contained in **RD43.1** and **RD43.2**.

# **B43.4** Discretionary Activities

There are no Discretionary Activities.

# **B43.5** Non-Complying Activities

B43.5.1 *Buildings* used for purposes that are not listed as Permitted or Restricted *Discretionary Activities*.

* Structure Plans		C43.2.1 Controlled Activities
For Sites 8, 29, 30, 31 & 45	C43.1.1 There are no <i>Permitted Activities</i> .	There are no Controlled Activities.
	C+3.1.1 There are no I emmea neuvines.	C43.3.1 Restricted Discretionary Activities
		There are no Restricted Discretionary Activities.
		C43.4.1 Discretionary Activities
		C43.4.1.1 Applications for a Structure Plan for papakainga, tourist activities, <i>tourist accommodation</i> and <i>marae</i> on sites 8, 29, 30, 31 and 45 identified on the Tangata Whenua Master Structure Plan.
		C43.5.1 Non-Complying Activities
		There are no Non-Complying Activities.
* Approved		C43.2.2 Controlled Activities
Structure Plans For Sites 8, 29, 30,	c letter I one wing the approval of a structure I tall in accordance with I tall c c letter, any activity of	There are no Controlled Activities.
31 & 45	a Permitted Activities.	C43.3.2 Restricted Discretionary Activities
	<ul> <li>(a) Location of <i>buildings</i> that are in accordance with an Approved Structure Plan.</li> <li>(b) Specific <i>conditions</i> – any specific condition granted by way of a <i>land</i> use consent is deemed to be a condition of an Approved Structure Plan for this <i>site</i>; and</li> <li>(c) Link to Other Rules – subject to paragraph (b) above, compliance with specified activity, <i>building</i> design, <i>effects</i>, infrastructure and utility services and subdivision rules.</li> </ul>	There are no Restricted Discretionary Activities.
		C43.4.2 Discretionary Activities
		There are no Discretionary Activities.
		C43.5.2 Non-Complying Activities
		C43.5.2.1 Activities that are not <i>Permitted Activities</i> .

I(Applicant or Agent for Applicant) have compourectly and provided the information required with my application for a Projection	
SIGNED:	DATE:

53

File No: 65-12-020

Doc No: RDC-128688 – 28 June 2010

Doc No: RDC-128688 – 28 June 2010 54 File No: 65-12-020

# LAKES A ZONE - SENSITIVE RURAL MANAGEMENT AREA - CUSTOMERS COPY

All words shown in *italics* within the Lakes A part of the District Plan and the attached checklist are defined within the District Plan. Those definitions most likely to need consulting while completing the attached checklist are reproduced below to assist with use of this checklist. Please consult the full text within the District Plan for definitions not listed.

AEP	:	Means Annual Exceedence Probability. A 2% AEP identifies a 2% (1 in 50) chance of there being an event (e.g. a flood) of this size or larger in any given year. Also known as a 50 year return period event.
		With regard to river AEP flood levels, the levels include margins to cover design assumptions, estimate imprecision, and artificial interferences with flow paths. With regard to lake levels, the levels include margins to cover estimate imprecision, waves and local wind set-up, seiche, and the length of time lake levels can remain high.
		The 2% AEP lake flood levels are: Okareka – 355.20 metres RL Moturiki datum Tarawera – 299.40 metres RL Moturiki datum Okataina – 314.90 metres RL Moturiki datum Rotokakahi – 395.90 metres RL Moturiki datum Tikitapu – 419.50 metres RL Moturiki datum
Building	:	Means any thing constructed, whether temporary or permanent, moveable or immovable, including but not limited to:
		<ul> <li>Additions to buildings;</li> <li>Tanks, containers, reservoirs or swimming pools exceeding 25,000 litres capacity;</li> <li>Cable cars, cable ways and similar devices; and</li> <li>Any thing that is a structural part of, or structurally attached to, a building including equipment, devices, tanks, masts, aerials, poles and satellite dishes;</li> </ul>
		But excludes
		<ul> <li>The interior of any building;</li> <li>Scaffolding erected temporarily while in the course of construction or maintenance purposes;</li> <li>Structures and Lakes Structures;</li> <li>Connections between structures and buildings by way of cables, wires, ropes and the like;</li> <li>Hard surfaces;</li> </ul>
		<ul> <li>Platforms, bridges, deckings and the like where they are less than 1 metre from the ground;</li> <li>Outdoor storage;</li> <li>Septic tanks and infrastructure or utility services placed below ground level; and</li> <li>Signs.</li> </ul>
Building Platform	:	Means the area of land on which a building is built or is to be built and includes any on-site effluent disposal system (e.g. a septic tank and its disposal field). The platform does not have to be shaped but can follow the natural lie of the land.
Buffer	:	Means a separation distance or an area used to mitigate or avoid adverse effects that arise from one place being experienced in another. Special management may be required within the buffer, such as planting or exclusion of buildings.
Disturbance	:	Means the removal, clearance, destruction, cutting, crushing, desiccation or burning of exotic or indigenous vegetation; except:
		<ul> <li>For normal domestic-scale trimming and maintenance; and</li> <li>The day to day maintenance of walking tracks; and</li> <li>The collection of plant material for scientific purposes, and</li> <li>The collection of plant material by the Tangata Whenua for maintaining traditional practices of rongoa (medicinal purposes), raranga (weaving) and mahi whakairo (carving).</li> </ul>
Earthworks	:	Means the disturbance of land surfaces by excavation or filling, but excludes normal domestic and reserve gardening activities, normal turf and pasture maintenance and renovation practices, and the maintenance of walking tracks, farm and forestry tracks, driveways and roads.
Ground Level	:	Means the natural level of ground before any earthworks have taken place. It also means the level of the ground after any authorised earthworks have been carried out before any subdivision is completed pursuant to section 224(c) of the RMA.

Doc No: RDC-128688 – 28 June 2010 55 File No: 65-12-020

#### Means the surface of the watertable. For the purposes of subdivision and development: Groundwater Where the groundwater is influenced by a river or stream, either an identified winter groundwater level is used, or the groundwater table is established with reference to the water level in the river table 2. Where the groundwater is influenced by a lake, the groundwater table is established with reference to the maximum control level for a controlled lake, or the 2% AEP flood level for an uncontrolled lake. **Hard Surface** Means an area of land that is paved with an all weather impermeable surface, such as concrete, asphalt or cobblestones, or covered with a decking or platform, but excluding: Paved strips less than 1 metre in width; Driveways less than 3.5 metres in width (for the purpose of Rule 11.0 but not for Rule 35.0); Farm tracks less than 3.5 metres in width: Decking or platforms less than 10 m2 in area; Timber decking that has gaps between the boards, where the rainwater falls through the gaps to the ground; Buildings; Structures: Lake Structures **Hard Surface** Means the portion of a site that may be paved or covered with hard surfaces. Any area provided for the purposes of access and including but not limited to roads, Maori roadways, rights-of-way, access Coverage lots, and access legs, shall be excluded from the calculation of hard surface coverage for any site. Indigenous Means any plant community containing indigenous species (which may include a canopy, subcanopy, understorey and ground cover as structural elements). It includes vegetation that has regenerated vegetation naturally or vegetation established with human assistance following disturbance or as mitigation for another activity. (Refer also to Indigenous Plant Species, Vegetation Unit and Vegetation Type.) Means any thing constructed, whether temporary or permanent, moveable or immovable, where any part intrudes into, or is placed over, the waters of a lake, or is on land that would be covered by water Lake Structures when the lake is at its 2% AEP flood level; and including: Buildings Structures Walls and retaining walls built of any material including rock riprap or spawls But excluding Boats, motor craft and vessels. Site Means: An area of land which is the smaller land area of either: a) Land comprised in a single allotment held in one certificate of title: or ii) Land comprised in a single allotment or the balance area on an approved subdivision scheme plan for which a separate certificate of title can be issued without further Council involvement. b) An area of land comprising two or more adjoining allotments held in one certificate of title that cannot be treated separately without the Council granting its consent. c) An area of land comprising two or more adjoining allotments held in two or more certificates of title where the titles are: i) Subject to Section 37 of the Building Act 1991: "Construction of building on 2 or more allotments"; or Held together in such a manner that they cannot be assessed individually without the consent of the Council. An area of Maori freehold *land* that either: Is land created by way of partition under Sections 297 and 301 of Te Ture Whenua Maori Act 1993 (The Maori Land Act 1993) and held in one Maori Land Court Title, or ii) Is land defined by survey and created by way of partition into one parcel to be held by an owner who is a member of the same hapu, or owners who are members of the same hapu, or Is land defined by survey and held in a Maori Land Court Title and for which ownership can be determined, or iii)

Is land defined by survey and created by way of partition for a site for a dwelling under Section 296 of Te Ture Whenua Maori Act 1993 (The Maori Land Act 1993).

Doc No: RDC-128688 – 28 June 2010 56 File No: 65-12-020

- e) An area of Maori Customary Land.
- f) Is land defined by survey and reserved under the Reserves Act 1977 or Te Ture Whenua Maori Act 1993 (The Maori Land Act 1993).

Not withstanding paragraphs a-f above, where land has been subdivided under the cross lease or company lease systems (other than unit titles), a site means an area of land containing:

- i) Building(s) for residential, commercial and industrial activities with any accessory building(s) and land exclusively set aside for the occupants/users of the building(s); or
- ii) Any share in the fee simple which creates a vacant part of the whole for future cross lease or company lease purposes; and

Not withstanding paragraphs a-f above, any land subdivided under the Unit Titles Act 1972 (other than unit titles) a site shall mean either:

- The area of *land* containing the principal unit (or proposed unit) on the unit plan, and any identified accessories to that principal unit, or in addition to the above, the following shall apply:
- ii) The underlying certificate of title of the *land* containing the unit titles, immediately prior to subdivision.

In addition to the above, the following shall apply:

- i) Where a site is crossed by a Zone boundary, the site is deemed to be divided into two or more sites by the Zone boundary; and
- ii) Where a site is divided by the District boundary, the area of the site remaining within the District shall be considered the site.

#### Site Coverage

Means that portion of the *site* over which *buildings* may be constructed.

Any area provided for the purposes of access and including but not limited to *roads*, Maori roadways, rights-of-way, access lots, and access legs, and any eaves of a *building* that do not exceed 0.6m in width shall be excluded from the calculation of *site coverage*.

#### Structures

- Means any thing constructed, whether temporary or permanent, moveable or immovable, that is not a building and that is above ground level, including but not limited to:
  - Tanks, swimming pools or containers that exceed 5000 litres capacity; and
  - Walls or retaining walls that exceed 0.5 metres above ground level in height;
  - Fences with panels, or with boards, pickets or rails that are closer together than their widths;
  - Utility services;
  - Towers, pylons, poles or aerials;
  - Antennas, satellite dishes, rods;
  - Caravans, tents, or other structures intended to be habitable;
  - Constructions designed for children to play on;

#### but excluding

- Hard surfaces:
- Lake structures;
- Outdoor storage;
- Road formations and access formations;

Scaffolding or falsework erected temporarily while used in the course of construction or maintenance purposes.

#### Sunlight Control Plane

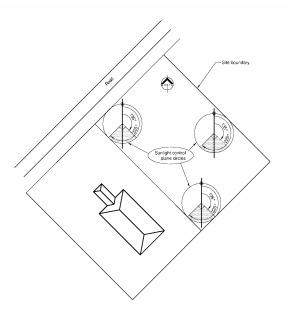
- Means a surface through which no part of a building may protrude. It is defined by:
  - Drawing sunlight control lines commencing at a height of 2.5 metres above and along the affected site boundaries; and
  - Pointing the sunlight control lines into the site at a 28° angle above the horizontal at right angles along the affected site boundaries.

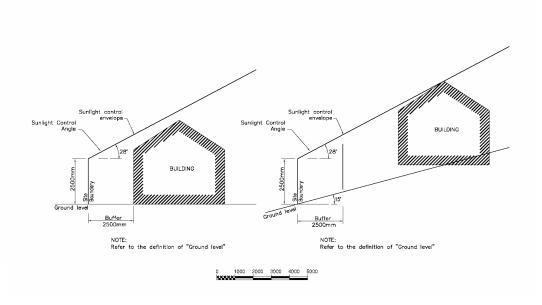
The site boundaries affected by the sunlight control plane are those that are touched by the shaded portion of the Sunlight Control Plane Circle (i.e. between 135° and 225° from true north).

Boundaries affected by the Sunlight Control Plane (refer to illustration examples below):

- 1. Identify true north on the site plan and orientate the Sunlight Control Plane Circle to the true north point.
- 2. Place the outside of the Sunlight Control Plane Circle to the inside of the site boundary. Move the sunlight control plane circle around the entire length of the site boundaries. The sunlight control plane shall apply only to the boundaries where the shaded area of the circle touches the site boundary.

Doc No: RDC-128688 – 28 June 2010 57 File No: 65-12-020





Viewpoint

Means a *viewpoint* identified in the Viewpoint Map and the schedule of *viewpoints* attached thereto. Check with Planning Services Dept or Volume II full text Lakes A. The assessment of any effect on a view shall be confined to those effects within any pair of viewshaft bearings as identified in the Viewpoint Map and schedule, when seen from the *viewpoint* that forms the origin of that pair of viewshaft bearings.

# Appendix K

See Lakes A zone - Volume II for details

Appendix F – As it applies to Lakes A zone for houses. For other activities see Appendix F of the District Plan

Activity	Parking Performance Standard
Household units (including dwelling houses, subsidiary household units,	1 for each unit, except for the Lakes A zone where 2 parking spaces for each unit shall be provided.
residential accommodation and all like activities	