## **APPENDIX 16.0**

## AMENDMENT TO PART 2 OF THE DISTRICT PLAN

### APPENDIX 16.0

### AMENDMENT TO PART 2 OF THE DISTRICT PLAN

The amendments to Part Two that provide for *Restricted Discretionary Activities* within the Lakes A Zone, and which were contained in this Appendix when it was notified on 13 May 2000, have been integrated into **Part Two** of **Rule 1.1** of the Lakes A Zone.

# APPENDIX 17.0 AERIAL PHOTOGRAPH OF TARAWERA SETTLEMENT AREA



## APPENDIX 18.0

## RURAL RESERVES OWNED BY THE ROTORUA DISTRICT COUNCIL

The reader is advised that the rural reserves within the Lakes A Zone owned and managed by the Rotorua District Council, are not sequentially numbered. There is difficulty in numbering the rural reserves sequentially and maintaining the integrity of the source document concerned. The source document was the Rotorua Rural Reserves Management Plan.

**APPENDIX 18.0** 

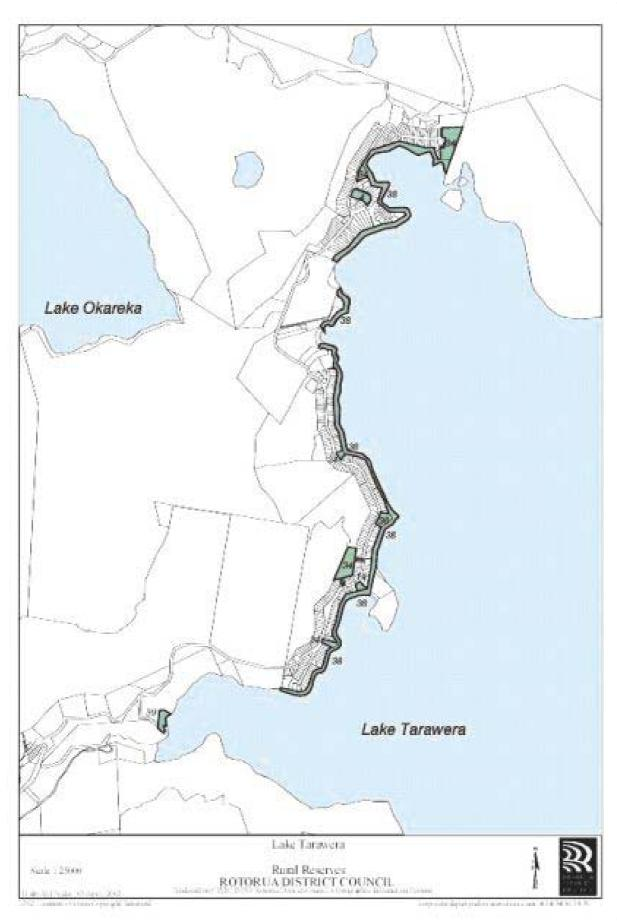
## RURAL RESERVES OWNED BY THE ROTORUA DISTRICT COUNCIL

Numbered on the following Diagrams

ACACIA ROAD LAKEFRONT RESERVE	1
ACACIA ROAD RECREATION RESERVE	2
ACACIA ROAD/LOOP ROAD CORNER RESERVE	3
ALEXANDER ROAD RESERVE	4
BLUE LAKE (LAKE TIKITAPU) RESERVE	5
BOYES BEACH RESERVE	6
KARIRI POINT RESERVE (BOAT SHED BAY)	14
LAKE OKARO RESERVE	17
OKAREKA HALL RESERVE	24
SPENCER ROAD RECREATION RESERVES	34
STEEP STREET RESERVE	35
STONEY POINT RESERVE	36
TARAWERA LAKESHORE RESERVES	38
TARAWERA LANDING	39
OKAREKA SCENIC RESERVE	53

 $\overline{p}^{(2)}_{i}$ 

E



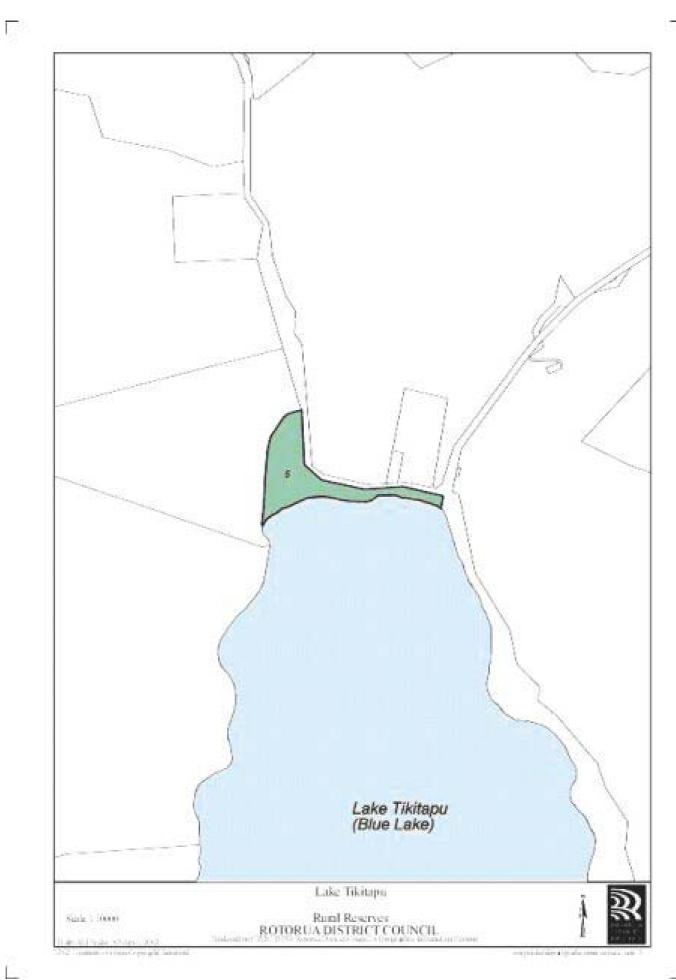
197

1

#### 9 December 2005

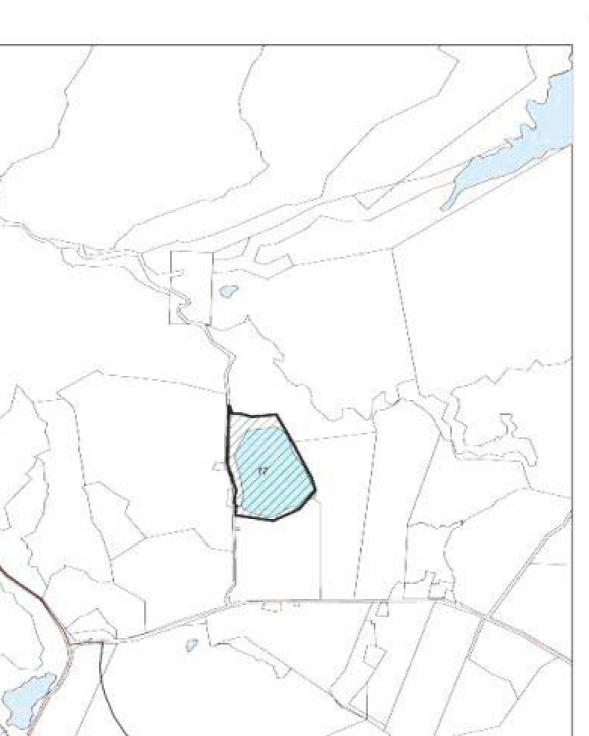



Doc.No.IT-28757



Doc.No.IT-28757

핏의





100

man and the second

3